1 Environmental and Social Screening Report: Installation of 2 MW Ground Mounted Solar PV in Fuvahmulah

The Screening Report must include a copy of the technical engineering design for the proposed intervention (where available), at least preliminary concept and description of the proposed project activity.

A. Description of Intervention

Project Identification

Project title	Installation of 2 MW solar PV Installation in Fuvahmulah under Accelerating Sustainable Private Investment in Renewable Energy (ASPIRE) project
Project Proponent	Ministry of Environment

Project Location

Location	(Location Map and Site Photographs to be Annexed): Attached in Annex1
Definition of Project Area	Fuvahmulah City is the third largest city in the country in terms of population size, with a resident population of 9873. Fuvahmulah is one of the most isolated islands in the Maldives, it is an atoll, an island and also a city. The island is located at
(The geographical extent of the project & areas affected during construction)	73°25′40"E, 0°17′53"S and lies between the equator and the southernmost Addu atoll. Fuvahmulah is the third largest island in Maldives with a land area of 424 hectares. As described previously it has the highest point in Maldives. In terms of environmental significance, about one third of the island is comprised of protected wetlands and marshland surrounding two of the largest freshwater lakes, namely Bandaara Kilhi (Figure 10) and Dhadimagi Kilhi, found in Maldives. These areas together with the unique thundi (sand spit) found in the island make up the Fuvahmulah Nature Park. Fuvahmulah is also famous for divers with 'Farikede Faru' being the most famous location. The dive spot is best known for an area on a rocky limestone plateau known as Thresher Point, named after two species of thresher sharks that frequent the area. Other marine life commonly seen in the area include whale sharks, ocean sunfish (Mola Mola) and oceanic manta rays (Manta birostris). The dive spot was declared protected on 4th February 2020.
Adjacent land and features	The proposed project is located in the airport. Vashoveyo Protected historical site is very close to the southern aw. This is an ancient circular bath with stone steps. This stone pool reveals great craftsmanship in the cutting of porites coral stone (hiriga) by the locals. The solar PV location north of the runway is 12 meters from this site see figure below



As for runway the northern section is 90 meters from runway and the southern section is 70 meters from the runway (see Annex 1)

. Project Justification

·	
Need for the project (What problem is the project going to solve)	This project is needed to achieve the objectives of Strategic Action Plan (SAP) 2019 to 2023 (https://presidency.gov.mv/SAP/) of the government which has clear targets to achieve in terms of renewable energy. In this regard, the target of the government is to achieve 20 percent increase of renewable energy in National Energy mix by 2023 when compared to 2018 levels (Target 2.1). This project will facilitate to achieve this objective.
	As identified in the social survey of the project Annex 4 of the report, the project aims to resolve many of the issues that exist in the power generation system of the island at present. Currently it is all diesel generated power in the island. By switching majority of daytime electricity generation to renewable energy the system becomes environmentally more sustainable. In addition, PV installation means less burden on existing generators, increasing efficiency of generators, hence less power disruptions are expected. Blackouts are one of the issues identified by the survey respondents.
Purpose of the project (what is going to be achieved by carrying out the project)	As per the Strategic Action Plan (SAP) 2019 to 2023 (https://presidency.gov.mv/SAP/) of the government it is a target of the government is to achieve 20 percent increase of renewable energy in National Energy mix by 2023 when compared to 2018 levels. To attain this target ministry aims to achieve 70% of peak load of electricity from renewable energy sources from all inhabited islands. This project facilitates to achieve this objective in Fuvahmulah. This project when implemented will achieve 67% of peak load of electricity from renewable energy sources.
Alternatives considered (different ways to meet the project need and achieve the project purpose)	Can explore other sources of renewable energy like wind or floating solar. However in terms of currently developed technology and context of Maldives Solar PV on land is most ideal. Another option is to put Solar PV on roof tops however since a number of roofs will need to be attained for this purpose and due

to long term nature of the project, land areas which can be used for multiple purposes are the most ideal.

Rooftops are considered not ideal because of the scale of the project and duration. I ha of roof space will be needed to install solar PV on the roofs. Will be difficult to find such large space for solar installation on rooftops on small islands. Furthermore legally this will require agreements to be signed with multiple roof owners hence more likely to have complications. Moreover rooftops are uncertain in terms of renovations needed to buildings within 15 years. If rooftops new buildings need to be prioritized which are not in abundant supply in most islands. Hence in islands where there is space that can be given for the purpose of the project land areas are preferred.

Fuvahmulah is an island with scarce land space due to a very large area of the island being protected wetland area. Hence the only feasible land available was from the airport location, which cannot be used for any other purpose due to civil

aviation restrictions.

. Project Description

Proposed start date	April 2021
Proposed completion date	March 2022
Estimated total cost	Total cost will depend on the investor selected
Present land ownership	The land is owned by regional airports an MOU was signed with regional airports for the purpose of the project (see Annex 7), moreover as airport space approval from Maldives civil aviation was attained (see Annex 5) and council no objection has been attained (see Annex 6).
Description of the project (with supporting material such as maps, drawings etc attached as required)	The project involves installation 2 MW at Fuvahmulah airport at either side of the runway. The project will be implemented by an investor selected through a bidding process. Annex 1 shows the map of solar installation site. An area of 24,958 will be utilized for the purpose of this project Annex 1. The ground mounted solar panels will be installed in two sections in either side of the runway (Annex 1). Check Annex (2) for detailed description.
Project Management Team	The project management team from the Ministry of Environment side includes the following members: Maumoon Khalid: Project Manager Thaalooth Rasheedh: Financial Management Specialist Mohamed Hamdhaan Zuhair: Environmental and Social Safeguards Specialist Abdulla Afsal: Procurement Management Specialist Ifaad Waheed: Communications Specialist
	Akram Waheed: Senior Energy Specialist

Nuzhath Ahmed: Project Coordinator
Aminath Hanaan Mohamed: Monitoring and Evaluation Specialist

B. Site Description Questionnaire

1. Site Setting and Land use/Ownership

- a) Who is the owner/occupier of the site (refer to land registry/title deed)? Owner of the site is regional airports. In addition to regional airports approvals have also been attained from Maldives Civil Aviation Authority and Fuvahmulah City Council (see Annex 8)
- b) What is the current land use of the site? Currently this is the airports ground
- c) When was the site first developed to the current land use? Fuvahmulah airport was officially opened on November 2011.
- d) What is the historical land use of the site prior to the current development of the site? Prior to airport being developed the area has been used primarily as an agricultural area. However following airport development the area is out of bounds to public.
- e) What is the current land use of the properties surrounding the vicinity of the site and adjacent to the site? (Request for land use plan with planned developments at the island/note land use during site vicinity walk around); Vicinity of the site as suggested other than airport infrastructure, there is as highlighted before Vashoveyo Protected site 12 meters from the northern Solar PV installation. In addition, as highlighted in the letter from council (Annex 6), the council aims to use the south side beach area as a tourism zone. As the PV installation is within airport boundary it will not impact this proposal of the council.

2. Consultations with island council/local communities and civil society organization

Minutes of the meeting undertaken with the council is provided in Annex 3. Outcomes of the online social survey that was undertaken in coordination with the council for the purpose of screening is attached to Annex 4.

For this environmental screening phase, consultation was undertaken with the council and an island wide survey was undertaken online by coordinating with the Fuvahmulah council. The details of these are provided in Annex 3 and 4 respectively.

A total of 156 responses were received from Fuvahmulah for the survey. This represents around 1.6% of the resident population. Despite the efforts to involve more women by the council by distributing the survey to women specific social media groups, majority of the respondents were men with 64% of the respondents. Majority of the respondents are youth of the island with 25 to 45 years being the dominant age group. Based on the survey results, overall it can be seen that the public of Fuvahmulah is very keen and positive regarding the project. With 96% of the surveyed public believing that the interventions planned under the project are beneficial. The text analysis done identified inherent environmental benefits of Solar installation and expectation for reduction in cost of electricity as the main benefits. In terms of location, 75.50% of the survey respondents are happy with the location, the concerns raised by the few can be appropriately addressed via mitigation measures. In terms of impacts, no major concerns were raised by the public, as for all the aspects raised majority of the public identified that there is no major impact or issue. The few impacts identified by some of the respondents related to safety due to airport, proximity to Vashoveyo protected site, impacts of dust and vibration and impacts on vegetation. All these potential impacts can be managed by proper mitigation measures. Details of the survey are provided in Annex 4.

Additional information required from island council:

1) Current and projected population; Based on 2020 predicted population (Bureau of Statistics)

Total: 9873 Male: 5199 Female: 4674

2) Number of households (and Empty houses); Based on information provided by council:

Households: 2613 Empty plots: 703

3) Planned development activities;

Near the project area the following developments are planned:

South side of the runway outside the airport boundary is planned to be developed as a tourism zone by the council (see figure below) and a new powerhouse is planned to be developed in the marked location below.



4) **Present employment by industry;** As per household income and expenditure survey of 2016:

Agriculture: 9%
Other Industry: 21%

Service: 68%

5) Income distribution;

Based on household income and expenditure survey of 2016 for Fuvahmulah Labour Force Participation rate is 48.7 % and as per the survey on average women earn MVR57.17 per hour while men earn on average MVR55.99 per hour

6) Public health status.

There is the Fuvahmulah Hospital located in the island.

C. Screening for Potential Environmental Impacts in relation to the proposed project intervention

	Screening question	Yes	No	Significanc e of the effect	Remarks
				(Low, moderate, high)	
Section	on A: General	•		•	
1	Will construction and operation of the Project involve actions which will cause physical changes in the locality (topography, land use, changes in water bodies, etc)	Yes		Moderate	Some vegetation needs to be removed from the southern section. In this regard, approximately 21 mature trees and many shrubs fall within the project footprint (see Annex 1). Moreover, part of this area needs to be levelled as it is higher than the surrounding area. Hence, in terms of landscape these changes will occur.
2	Will the Project involve use, storage, transport, handling or production of substances or materials which could be harmful to human health or the environment or raise concerns about actual or perceived risks to human health?	Yes		Moderate	In terms of storage will include the storage of panels, concrete, aggregates, cables and wiring, steel members, water proofing agents, any other treatment chemical approved by civil engineer and small quantities of used oil and fuel for batching plant maybe stored temporarily.
					Risks may include the following: Risk of spills from fuels, chemicals, waste oil and other hazardous materials used during construction phase. Health risks associated with storage, handling and transport of Solar PV. Health and safety risks associated with construction work Glare risks during operation phase to aircrafts that use the airport and also the air traffic control tower.

				 Risks to aircraft and airport
				operations while working in the
				airport.
3	Will the Project produce solid wastes during construction or operation?	Yes	Moderate	Waste generated during construction phase can be categorized as construction waste and general waste.
				Construction waste will involve packaging, excess soil from earth works, used oil from vehicles and batching plant and any leftover material from cutting material (eg: cut wires, pieces of steel etc). Any construction waste can be first checked whether it can be reused within the island. Whether the island community needs it can be checked through the island council. Any remaining waste can be transferred to Regional Waste Management Facility at Thilafushi.
				General Waste will involve food waste and other general day to day waste from the workers. This waste will be managed through the Island Waste management stream.
				As for operational phase Solar Panels once the lifetime is up will be a significant waste. The investor may want to replace some panels during operational phase to increase efficiency. In general the life of a Solar panel is expected to be around 25 to 30 years.
4	Will the Project release pollutants or any hazardous, toxic or noxious substances to air?	Yes	Low	Overall, as it is a renewable energy project the project will facilitate to improve air quality, as emissions from diesel powerhouses will be reduced.
				However, some negative emissions can occur from vehicles used in the project during both construction and operational phase.
				In addition, dust will become an issue, especially during concrete mixing

				works. When crystalline silica particles from concrete are inhaled for a prolonged period it can cause diseases like Silicosis, Lung Cancer, Chronic obstruction pulmonary disease and kidney diseases. As all construction materials needs to be imported, this again increases the carbon
				As Maldives, at present, does not have a hazardous waste management facility, once the lifetime of the panels are up it needs to be transferred to a facility in another country. This transfer will increase the carbon footprint of the overall project. However, it is likely that such a facility will be there before the 20 to 30 year lifetime of the installed panels
5	Will the Project cause noise and vibration or release of light, heat energy or electromagnetic radiation?	Yes	Low	For construction phase for land structures, if pad footings are used noise will be generated, especially during concrete mixing. However, significant noise is not anticipated other than this at the construction site, as pad footings are considered at this stage as the preferred foundation method (Annex-1 project description). However, if piling method is decided following detailed design, depending on method, it will lead to considerably more noise impacts. Even if piling, screw piling method needs to be considered first if practical as it leads to significantly less noise.
				At a conceptual level pad footings are considered as the preferred foundation method (see Annex 1 project description). Hence vibration impacts are unlikely to occur if this method is adopted. However if piling is undertaken vibrations can occur. If piling is considered during detailed design stage,

				practical as it causes considerably less vibration. Moreover, feasibility and ground condition needs to be considered if piling is to be undertaken. As mentioned previously as work is undertaken in an airport all requirements of the airport operator and aviation security command needs to be met. As for operational phase, glare will be the main issue of concern.
6	Will the Project lead to risks of contamination of land or water from releases of pollutants onto the ground or into surface waters, groundwater or coastal waters?	Yes	Low	Contamination during construction phase is likely from leakages that may arise from any chemicals, or hazardous waste that is stored.
7	Will the project cause localized flooding and poor drainage during construction? Is the project area located in a flooding location?	Yes	Moderate	Currently the south side where the panels are proposed to be installed is slightly higher up than the surrounding. The area needs to be levelled, also while levelling is undertaken it is essential to ensure that no negative impacts occur on the runway. If not properly levelled following construction of panels and cable laying can lead to localized water accumulation.
8	Will there be any risks and vulnerabilities to public safety due to physical hazards during construction or operation of the Project?	Yes	Moderate	As the proposed site is within the airport boundary, public access to the site will be minimal, hence the exposure of public to hazard will be very minimal, in terms of physical contact. However, as the site is an airport site, the public safety issue of concern will be any risks of accidents as a result of the project both during construction and operational

					phase. Glare will be the main concern during operational phase. Other than this will be risks during the proposed cable laying which will be the works undertaken outside airport footprint, this is however a small component and will only lead to road closure to a short period of time. Proper safety signs and coordination with council and police should be undertaken to minimize any impacts on the public.
9	Are there any transport routes on or around the location which are susceptible to congestion or which cause environmental problems, which could be affected by the project?	Yes		Low	As the majority of the construction works are undertaken inside the airport boundary, road closures for significant amount of time are not envisioned. However, can occur for a short period of time during outer road crossing of the cables.
10	Are there any routes or facilities on or around the location which are used by the public for access to recreation or other facilities, which could be affected by the project?		No	N/A	
11	Are there any areas or features of high landscape or scenic value on or around the location which could be affected by the project?		No	N/A	There are not such places as it is an airport location.
12	Are there any other areas on or around the location which are important or sensitive for reasons of their ecology e.g. wetlands, watercourses or other water bodies, mountains, forests which could be affected by the project?	Yes		Low	The island have two protected wetlands which makes significant portion of the island. The construction site is away from these areas. However, as construction workforce will be based on the islands for the construction period the workforce needs to be made aware of the pertaining rules and regulations of the Protected Areas.

13	Is the location within or adjacent to the coastal zone? If so, what is the distance to the coast?	Yes	Low	No vegetation within the legally recognized Environmental Protection Zone (EPZ) which is 20 m from shore will be removed as part of the project and project footprint is outside this zone.
14	Are there any areas on or around the location which are used by protected, important or sensitive species of fauna or flora e.g. for breeding, nesting, foraging, resting, migration, which could be affected by the project?	Yes	Low	See Section A question 12
15	Are there mangrove, coral reef, sea grass bed, turtle beach habitats etc within close proximity?	Yes	Low	See Section A question 12
16	Is the project located in a previously undeveloped area where there will be loss of green-field land	Yes	Moderate	Some vegetation needs to be removed from the southern section. In this regard, approximately 21 mature trees and many shrubs fall within the project footprint (see Annex 1).
17	Will the project cause the removal of trees in the locality?	Yes	Moderate	See Section A question 16
18	Can any of the identified historic or culturally importance sites on or around the location be affected by the project?	Yes	Low	There is the Vashoveyo protected site which is around 12m west of the northern Solar PV installation site. Considering the distance and the type of construction activity undertaken this area is unlikely to be affected by the project, despite this fact the issue was raised by some of the social survey respondents.

					In case of chance find the procedure highlighted in section 6.7 of the ESMF of the project needs to be followed.
19	Are there existing land uses on or around the location e.g. homes, gardens, other private property, industry, commerce, recreation, public open space, community facilities, agriculture, forestry, tourism, mining or quarrying which could be affected by the project?		No	N/A	As airport location no such areas. However as mentioned previously council plans to develop the southern area immediately outside the airport boundary as a tourism zone.
20	Are there any areas on or around the location which are densely populated or built-up, which could be affected by the project?		No	N/A	As airport area no such areas.
21	Are there any areas on or around the location which are occupied by sensitive land uses e.g. hospitals, schools, places of worship, community facilities, which could be affected by the project		No	N/A	As airport area no such areas.
22	Are there any Defence Installations / Airport Routes	Yes		Moderate	See section A questions 5 & 8.
23	Are there any areas on or around the location which contain important, high quality or scarce resources e.g. groundwater, surface waters, forestry, agriculture, fisheries, tourism, minerals, which could be affected by the project?		No	N/A	
24	Are there any areas on or around the location which are already subject to		No	N/A	

	1 11 22 2 2 1	T 1	_	
	pollution or environmental			
	damage e.g. where existing			
	legal environmental			
	standards are exceeded,			
	which could be affected by			
	the project?			
25	Will the project involve	No	N/A	Does not involve treatment of Solid
	treatment of Solid Waste, if			waste, construction waste will be
	so indicate the amounts,			required to be transferred to regional
	nature of waste and briefly			waste management facility, any
	describe proposed waste			domestic general waste generated by the
	management technologies to			construction/operation work force will
	be implemented on site.			be managed through the island waste
	1			stream.
Section	on B: Specific Screening Quest	 ions on Floati	ng Solar	
3	Water body identified for		N/A	
5	floating solar is lagoon,		IN/A	
	coastal water way,			
	•			
	harbor/jetty area or other,			
	please provide details in the			
4	comments of the site		N7/ A	
4	Is the identified water body		N/A	
	is used for water supply?		NT/A	
5	Is the identified water body		N/A	
	used for fishing activities?		NT/A	
6	Is the identified water body		N/A	
	used for any other human			
	activity, such as recreation,			
7	docking of boats etc?		DT/A	
7	Will the project activity restrict access to the water		N/A	
	body or lead to safety			
0	concerns?		NT/A	
8	Will the establishment of the		N/A	
	Solar PV lead to aesthetic			
Section	issues on site. on C: Social Impact Screening			
		\$ 7	T .	A - : 1 4: C - 1 : - 41
1		Yes	Low	As identified in the social survey
				undertaken for the project (Annex 4), the
				community mostly sees the project to be
	Will the project create			beneficial, with 96% of the survey
	significant/ limited/ no			respondents suggesting the project will
	social impacts? If so please			be very beneficial. In terms of location
	provide details of what they			75.50% of the survey respondents were
	will be.			happy with the location.
				Some were concerned about the safety
				impacts on airport and the impacts on
				Vashoveyo Protected site. Glare

					assessment and necessary permits from civil aviation will be attained to ensure aviation safety. As for Protected historical site, the location is 12 m from the site and as no piling activities are anticipated, impacts are unlikely to occur to this site.
2	Land acquisition resulting in loss of income from agricultural land, plantation or other existing land-use.		No	N/A	As this is land allocated for airport no such issues will occur.
3	Land acquisition resulting in relocation of households.		No	N/A	see above
4	Cause any reduction of access to traditional and river dependent communities (to river and areas where they earn for their primary or substantial livelihood).		No	N/A	
5	Cause any displacement or adverse impact on tribal settlement(s).		No	N/A	
6	Lead to any specific gender issues.		No	N/A	No gender specific issues were identified by any survey respondents during the survey. As identified previously, despite the attempts by the council, majority of the social survey respondents are men. As per the stakeholder engagement plan developed for the project, consultation will be undertaken throughout project implementation thus, once Covid restrictions are lifted more focused consultations could be undertaken.
7	Will the project create significant / limited / no Social impacts during the construction stage?	Yes		Low	All risks already covered in section A
Section	on D: Impacts of Construction	1	1		
1	Will the project lead to flooding of adjacent areas		No	N/A	No, further details have been provided in section A question 7
2	Will it involve the improper storage and handling of substances leading to contamination of soil and water	Yes		Low	Further details have been provided in section A question 7

3	Will the activity lead to elevated noise and dust emission?	Yes	Low	Considering the scale of works will be limited. Noise generated will be mostly due to operation of installation machinery and from batching plant. Dust will mostly be generated during concrete mixing process.
4	Will project activities lead to disruption to traffic movements	Yes	Low	As highlighted in section A question 9, minimal disturbance can occur during cable laying.
5	Will project activities lead to damage to existing infrastructure, public utilities, amenities etc.	Yes	Moderate to High	As the project involves digging and certain amount of cable laying, during construction phase possibility of chance damage is there. This may include damage to sewer pipes, telephone cables, cable TV lines and water pipes. In such a scenario temporary disruption of these services may occur to certain households. Thus, it is important to attain prior knowledge of existing cables and service pipe locations of the island.
6	Possible conflicts with and/or disruption to local community	Yes	Low to Moderate	 As highlighted accidental damages to cables and utility lines may occur. This may lead to disruption of service to public. These can be reduced by using the mitigations highlighted in section D question 5. Conflicts may occur if any human health impacts occur to the public due to negligence of construction work force. This

					can be reduced by following the mitigation measures highlighted in section A question 8. • Moreover, especially if foreign work force is involved conflicts may occur with local community. • It is imperative that the comprehensive Labour Management Procedures (LMP) developed for the project is followed (link: https://www.environment.gov.mv/v2/en/download/10026)
7	Are there adequate facilities for storage of construction goods & materials	Yes		Low	The location will be finalized close to mobilization. As an indicative site there is the location currently utilized by a road development contractor (see below). The area is likely will be available in time for this project. If not available council suggested alternative location will be identified close to construction. There are not much residential developments close-by to this site.
8	Will need to establish facilities for storage of any hazardous material	Yes		Low	Possibly the contractor may have chemicals such as water proofing agents, concrete admixtures, waste oil that needs storing.
9	Facilities for long term housing for operational workers		No	N/A	For a facility like this not much operational staff are required. The investor will be encouraged to employ local staff within the island for the

				project, or the investor staff maybe based in capital Male' and may visit these sites for routine inspections. Investors will be encouraged to train and involve local community during operational phase of the project as per the contracting arrangements. Therefore it is unlikely that there will be a need for long term house of operational workers on site.
10	Will the construction works (Permanent &Temporary) lead to alterations of the site	Yes	Moderate	The works will involve putting permanent ground mounted PV panels. Moreover, temporary digging is involved during construction phase.
11	Are facilities for construction workers (temporary labour camp, drinking water, waste disposal, etc.) required during implementation	Yes	Moderate	These need to be ensured once the investor is chosen, the chosen investor should ensure these. The investor will choose to rent or to make labour camp at council designated land. A potential area suggested by council is provided in section D question 07. For labour camps some environmental and social risks that are involved can be summarized as below: • Lack of sanitation and clean drinking water at the project site. • Over congestion of work force in a small space can lead to disease and other such outbreaks. Often foreign labour in Maldives are housed by contractors in unhygienic and inhumane conditions. • Lack of access to shower facilities. • Food being served in unhygienic conditions. • Lack of availability of adequate meals. • Lack of clearly demarked designated areas for waste disposal can lead to unhygienic living/working environment which can lead to disease etc.

					 Areas in living and working quarters where water can collect can lead to mosquito breeding which in turn can lead to outbreak of mosquito borne diseases within the work force. Pest infestation in the work space and living quarters can lead to unhygienic working/living conditions and can lead to serious disease outbreaks. If foreign labour is involved social conflicts with the community due to differences in culture. If project undertaken during Covid 19 situation. Chance of transmission of Covid from the workforce to the community.
12	Are facilities for disposal of solid waste available on the Island- please specify the forms in the comments	Yes		Moderate	An operational Island Waste Management Centre (IWMC) is available at the island. However only domestic general waste produced by the workers will be managed through this site, for construction waste, the investor will be required to take the waste to the nearest regional waste management facility for disposal (Construction waste currently accepted at Thilafushi facility only).
Section	on E: Cumulative Impacts				
1	Cumulative effects due to proximity to other existing or planned projects with similar impacts		No	N/A	As airport area, no similar projects undertaken at the site. Hence, no cumulative impacts are anticipated.

8. Project operating requirements

		Yes	No
24	Does the project belong to a prescribed category of		No, But screening will be
	the Environmental Protection Authority for EIA		undertaken in parallel to this
			World Bank screening
25	Does the project need to obtain clearances from	Yes. The following approval	
	agencies such as the EPA, Island Council, Atoll	have already been attained	
	Council etc:	(see Annex 7 and 8, 9):	
		1. MOU signed with	
		Regional Airports	

confirming	ne
location	
2. Approval from	
Maldives Ci	ril
Aviation Authorit	7
3. Approval from t	ne
city council	
In addition screeni	ng
document will be submitted	ed
to EPA for a screeni	ng
decision.	
As per the ESMF of t	ne
project following screeni	
the investor will underta	ce
the required assessments.	

9. Conclusion and Screening Decision

Summary of environmental effects:

Assuming that all mitigation measures are implemented as proposed, the following effects cane be predicted

	N/S - Effect not significant, or can be rendered insignificant with mitigation
✓	SP - Significant positive effect
	SN - Significant negative effect
	U - Outcome unknown or cannot be predicted, even with mitigation

10. Screening Decision Recommendation (check one):

All potentially adverse effects can be classified as general construction related impacts and are mitigatable with known technology and operational impacts are minimal. Public concern does not warrant further assessment.
Therefore, standalone Environmental and Social Assessment not required, an Environmental and Social Management Plan would be required prior to the project proceeding.

√	Potential adverse impacts are significant, hence, a standalone Environmental and Social Impact Assessment, including an Environmental and Social Management Plan is needed before the project can proceed An indicative mitigation plan to the identified risks are provided in Annex 9
	Potential adverse impacts are significant, hence project cannot be justified

11. Details of Persons Responsible for the Environmental Screening

Screening report completed by:

Name and Designation: Mohamed Hamdhaan Zuhair (Environmental and Social Safeguards Specialist,

Ministry of Environment)

Date: 08th September 2020

Signature:

Note: Recommend to undertake ESIA as construction undertaken at an airport location and the project involves vegetation clearance and levelling activities.

Screening report reviewed by:

Name and Designation: Maumoon Khalid, Project Manager

Date: 08th September 2020

Signature:

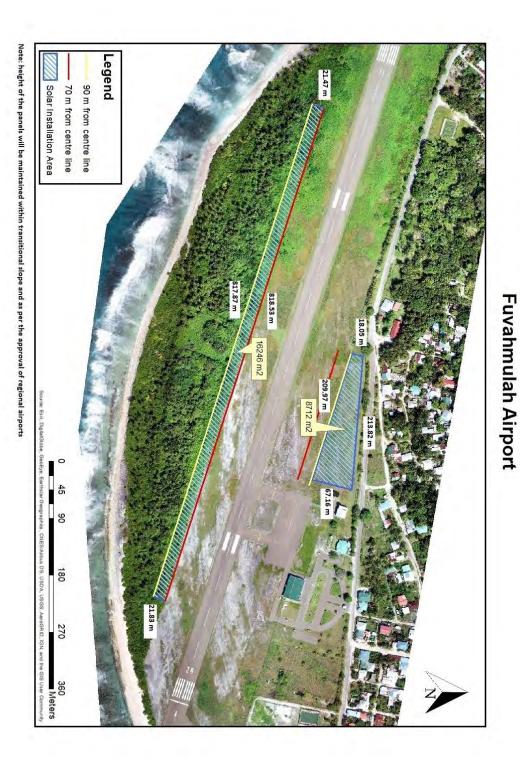


Approved by: (world bank approved via email)

Name and Designation:

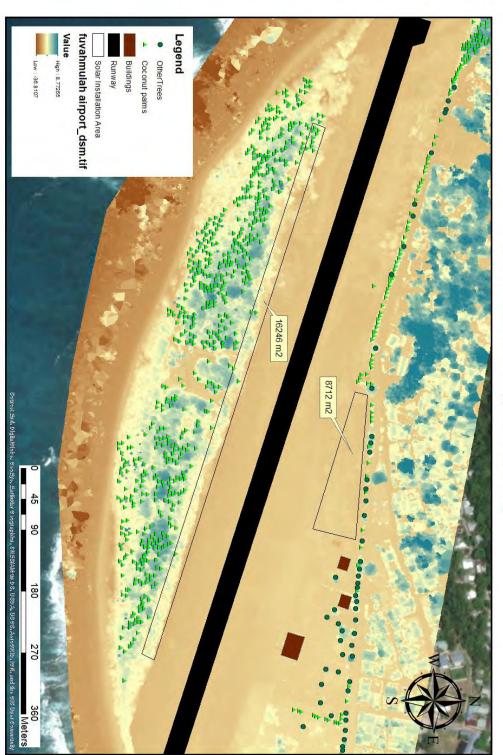
Date:

2 Annex 1: Location Map



pg. 21

Fuvahmulah Vegetation Map



3 Annex 2 Project Description

3.1 Accelerating Sustainable Private Investment in Renewable Energy (ASPIRE)

The Government of Maldives, since 2009, has embarked on a policy to achieve low carbon development and reduce dependence on fossil fuel. One of the approaches to achieve these targets is through scaling-up of renewable energy resources, particularly solar and wind energy.

The Maldives being one of the pilot countries of the Scaling-Up Renewable Energy Program in Low Income Countries (SREP), an Implementation Plan (IP) was submitted to the Climate Investment Fund (CIF) on October 2012. This SREP-IP, which was endorsed in November 2012 sub-committee, aims to "develop renewable energies on a large scale, to effectively contribute to poverty reduction and sustainable development".

Thus, a program called Accelerating Sustainable Private Investment in Renewable Energy (ASPIRE) has been conceptualized within the boundaries of the SREP and policies of the government. This program aims to encourage involvement of private parties in the renewable energy sector of the Maldives. The program will combine technical assistance with private sector investment, to scale-up the deployment of PV based generation on the islands.

The aim of ASPIRE project is to encourage and facilitate private investments in the RE sector by addressing the barriers,namely:

- Associated high risk of investing in RE sector such as high capital investments with repatriation of profits.
- Limited local familiarity with the technology
- Little private sector exposure to the institutions in the sector
- Lack of fully evolved regulatory framework in the sector
- Domestic capital has little experience and/or appetite for investing in this sector
- Small scale of power distribution and dispersed investment projects make it difficult to attract private sector and to reach economies of scale.

This is the third subproject implemented under ASPIRE operations following successful 1.5 MW and 5 MW bid awarding.

3.2 General Description of the project

The project involves installation 2MW of Solar PV at Fuvahmulah airport. The project is planned to be implemented at Fuvahmulah airport. The project will be implemented by an investor selected through a bidding process. Figure 1 shows the map of solar installation site. Illustration of how the area look following solar installation is provided in Figure 2. An area of will be utilized for the purpose of this project (Figure 1). The ground mounted solar panels will be installed in two locations of the airport. Approval have been attained from Maldives Civil Aviation (see Appendix 1) and an MOU has been signed with regional airports for corporation during project period.

Fuvahmulah Airport

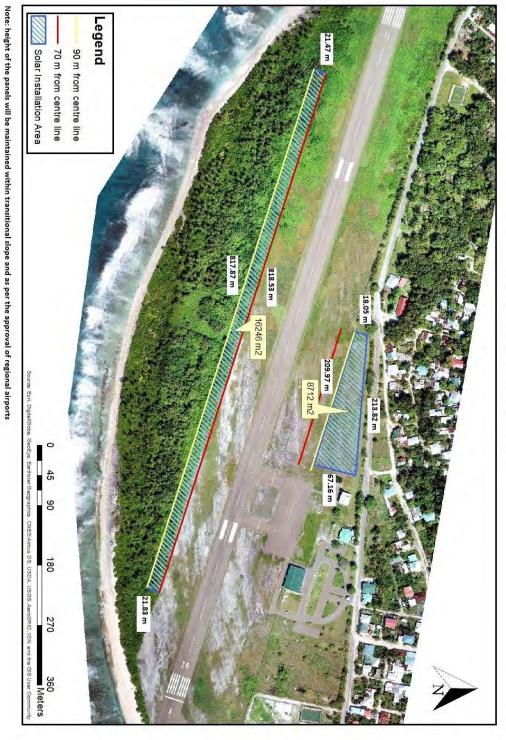


FIGURE 1 SOLAR INSTALLATION LOCATION FUVAHMULAH

3.3 General Method Statement for construction

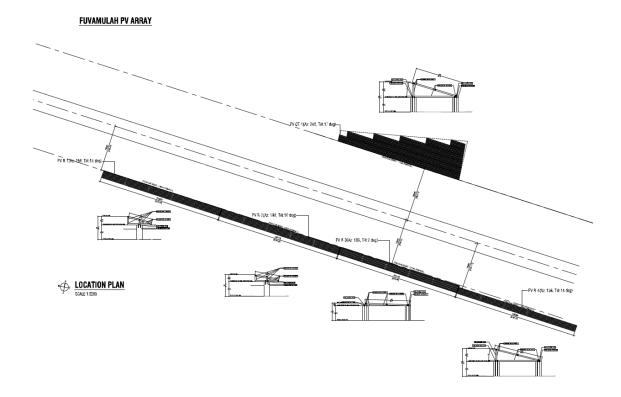


FIGURE 2 FUVAHMULAH AIRPORT PV LAYOUT

3.3.1 General

This statement will focus on describing the general process of planning, organizing and implementation of ground mounted structures for solar PV. This is general statement and pad footing is the method considered here, following detailed design the method may change.

3.3.2 Purpose

Plan, design and build the project parameters as per schedule and delivering a successful outcome. This methodology will briefly explain on how the design stage and construction stage would be carried out. Anticipated difficulties and limits can be identified and tackled in due time giving way to progressive work.

3.3.3 Scope

Scope of works associated with this project are

- 1- Site Preparation
- 2- Foundation
- 3- Erection of steel structure
- 4- Installation of solar panels

3.3.4 Site Preparation

Upon site handover, all setting out points, benchmarks, site rails, pegs and other survey points shall be clearly marked and protected from damage or disturbance during the execution of the works. Benchmarks and levels shall be verified by the Contractor and approved by the client. The Contractor will also check the site surveys for dimensional and level accuracy and reporting any discrepancies before building work commences. Working areas shall be cleared from any vegetation or trees or any property of island council. Only necessary trees need to be removed, smaller trees and shrubs should be relocated to another location. For every tree removed, two trees need to be planted at a location identified by the client upon consultation with the island council. Strictly following client instructions for clearance. Special attention given to services running underground.

3.3.5 Foundation

3.3.5.1 Excavation works and Backfilling

Once the site footing has been marked and approved by the client, excavation work is to commence. Initially, the water table level of the island shall be identified, and if dewatering is to be carried out, it shall be done following EPA guidelines and the island council's regulations and instructions. Special consideration to be taken not excavate below the required depth and not disturb the soil below or surrounding the foundation footings. Excavation shall be done by while supporting the excavated areas by an approved shoring procedure.

Before backfilling is done to the excavated area, all concrete surface shall be applied with approved bituminous waterproofing as per clients approval. Backfilling shall be done in layers of 150mm and to be compacted between layers.

3.3.5.2 Lean concrete

Upon completion of excavation works to foundation depth, the surface shall be levelled and compacted to receive lean concrete. Mix ratio for lean concrete shall be in the proportion 1:2:6 (cement: fine aggregate: coarse aggregate) by dry volume. Lean concrete shall be mixed with concrete mixer and completed without breaks in between for a single footing. An approved Damp-proofing membrane to be applied to the top of lean concrete.

3.3.5.3 Formworks

Formwork shall be performed to obtain accurate concrete following the design drawings. Formworks are to comply with an approved standard. Formwork shall be firmed and secured to bear the force of concreting and tightened to avoid cement paste seeping.

Sheathing for formwork shall be waterproof film-coated plywood of not less than 12 mm thick. Joint of sheathing shall be butt joint and firmly assembled.

The minimum period for keeping the forms in position and for watering after laying the concrete shall be 24hrs for the pad footings and column stumps.

Forms shall be removed in such a manner as to ensure the complete safety of the structure so that there is no shock or vibration as would damage the reinforced concrete.

3.3.5.4 Placing of Reinforcement

All reinforcement shall be inspected by the client and approved before concrete is placed in the forms. Reinforcement intended for contact when passing each other shall be securely tied together with binding wire. The binders shall tightly embrace the longitudinal reinforcement to which they shall be securely bound. Binding wire shall be turned in from the formwork and shall not project beyond reinforcing bars.

The cutting, bending and fixing of the reinforcement to follow an approved standard. They shall be cleaned before use so that it is free from rust, oil, dirt or other coatings that reduce bond.

General specifications shall comply with the requirement of an approved standard and follow the specification of the design drawings.

Nominal reinforcement cover shall be minimum 50mm and maximum 75mm.

3.3.5.5 Concrete

Before placing of concrete, all the areas where concrete is to be deposited shall be cleaned, and sheathing shall be sprinkled with water. Subsequently, water accumulated in the form shall be removed.

The concrete mix shall be done by batching plants and delivered to site through transit mixer trucks or mixed on-site with approval of the client.

Maximum free fall of concrete to be maintained below 1.5 meters, from mixer truck to foundation footings.

Once placed, concrete shall be compacted using vibrators with adequately sized pokers. Spare Vibrators shall be made ready at the site for contingencies. Concrete compaction shall be done until the mortar fills the spaces between the coarse aggregates and begins to cream up to form an even surface when this condition is achieved, vibration shall be stopped at compaction area and continued to the next pouring area. The vibrator shall not be operated on the same spot for more than 30 seconds at the same spot.

The maximum time interval between placements of continuous concreting shall not be more than 0.5 hours. However, when special measures are taken, this time limit may be changed according to the instruction or approval of the client. The time limit from start of mixing to completion of placing of a batch, as a rule, shall be 30 minutes. All joints for columns and beams shall be kept rough.

Concrete mix ratio for reinforced concrete shall be as per grades specified in the drawings.

After the concrete has been placed, the concrete surface shall be kept moist by spraying with water for curing for at least 4 days for pad footing and 7 days for column stumps.

3.3.5.6 Testing

Slump test

Upon delivery of concrete by transit mixture truck, before placement slump test will be done to ensure w/c ratio and consistency of concrete.

The slump cone is filled to a quarter depths and tamped 25 times. Filling and tamping are repeated three more times until the cone is full and the top smoothed off. The cone is removed, and the slump measured, for consistent mixes the slump should remain the same for all samples tested

Cube test

150 x150 x150mm concrete cubes will be taken from different concrete batches and tested for compressive strength. Cubes shall be taken from different mix batches. Each mould will be filled in three equal layers; 35 strokes with a tamping bar will tamp each layer. The samples will be covered with a damp sock and left for 24hrs before removing the mould. Samples will be wet cured for 7days and 28 days for testing, respectively.

3.3.6 Bolted connections

If the superstructure connection with substructure requires bolted connections, it is extremely important that anchor bolts be placed accurately in accordance with the anchor bolt setting plan. All anchor bolts will be held in place with a template or similar means, so they will remain plumb and in the correct location during placing of the concrete.

3.3.7 Erection

Erection will shall be done by completing bay by bay. The proper completion and plumbing of this first bay is extremely important. Although several methods are used to erect rigid frames, the best practice is to erect the columns first, tie them together with the girts and tighten the anchor bolts.

After the columns have been erected, the rafter/tie beams is hoisted into place and connected to the columns. The flange brace will be bolted to the rafter prior to raising in order to save time. The hoisting equipment should never be released from the rafter/tie beams until the frame is adequately braced, so it cannot buckle or tip.

3.3.8 Lifting cables and spreader bars

In all instances the length of the lifting cables should be such that the angle between the rafter and the lifting cables is no less than 45 degrees. To reduce the severe compression stresses at the ridge of the rafters that are created by the angle of lifting cables, a spreader bar is recommended, which allows the lifting cables to be parallel to each other (Figure 3).

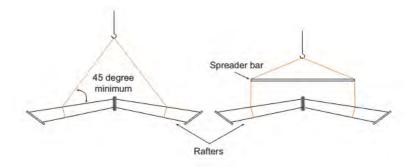


FIGURE 3 HOISTING CABLES

3.3.9 Completing and Plumbing the first bay

After the first intermediate or interior frames have been set, all purlins, rafters and girts shall be installed in the braced bay and the entire bay plumbed, aligned and braced before proceeding further. If the structure is designed without cable bracing, temporary bracing shall be provided (Figure 4). When this bay is properly and accurately plumbed and braced, the remaining members, to a large degree, will automatically plumb and align when installed. Only a final check of the building plumb remains, and few adjustments, if any, will be necessary.

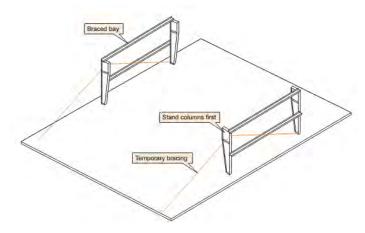


FIGURE 4 BAY ERECTION AND TEMPORARY BRACING

3.3.10 Precautions when erecting frames

- 1- Rigid frames, especially free ends or cantilevered sections should never be left "for the day" in an unsupported, unbraced or unguyed condition. Such practice has resulted in the total loss of considerable amounts of erected steel because of wind.
- 2- Additional care required in the erection of lighter suctions. They are much more apt to buckle during erection, and consequently require greater care in rigging and handling.
- 3- Hoist cable capacity to be verified before hoisting to ensure the cable has the required tension capacity to carry the steel sections.

3.3.11 Installation of Panels

Panel installation shall only start after completing the steel structure with bracing and purlins. All connections shall be tested and approved before panel installation.

3.3.12 Health and Safety

An independent scaffolding shall be erected to each external faces of the structure. Anyone working on or visiting the site will be required to wear safety helmets and operatives will use other protective clothing (PPE) depending on the type and location of work. The safety supervisor shall attend regular meetings with the planning supervisor and cooperate with site regulations to maintain the client's good safety record. The contractor should comply with the Health and Safety Regulation (2019/R-126) and should comply with the Labour Management Procedure developed for the project.

Care should always be taken when working with panels. Use safety lines and nets when necessary.

Storage and handling of panels shall be supervised at all times and panels shall never be used to walk on or as a platform.

Precautions shall be taken to secure structure during assembly. Temporary bracing may be required to stabilize the structure during erection. The structure shall never be left unbraced at any point during the erection process.

3.3.13 Cable Laying

This subcomponent involves connecting the panels to the existing grid of Fuvahmulah. The connections will be made as shown in the figure below (green lines represent the connection of panels to the powerhouse).



FIGURE 5 SOLAR PV GRID CONNECTION DETAILS

The following procedure will be followed by investor/contractor when laying the cables:

- Before trenching, the Contractor will obtain information on already existing power cables, communication
 cables, cable TV cables and sewerage and water mains will be gathered and the route of such cables and
 pipes identified on the land use plan.
- The Contractor will safeguard the existing infrastructure of various service providers, during trenching. Claims and liabilities arising from such damages will be the responsibility of the Contractor. The Contractor will also be responsible for making good any damage caused by him to public property. Work will be carried out in a manner which will ensure the safety of both the public and the workers.
- Both sides of the trench will be either sloped or protected by other means in accordance with the soil conditions encountered and the safety regulations to be observed.
- Cable lying in open trench for more than two weeks shall be protected against the radiation of the sun.
- Open trenches will be properly secured by red warning tapes on both sides along the trench. Flashing orange colour lights clearly visible from a reasonable distance will be placed around the open trench, at night.
- Cable trench will be cleaned from dirt etc. before closing.
- Trenches will be closed as soon as possible to avoid excessive ingress of dirt, damage and inconvenience to the pedestrians and traffic.

Detailed step by step procedure for cable burying and backfilling is described below:

- First, the trench will be excavated to a depth of 1 m.
- Then the trench will be filled with 100mm thick layer of clean or screened sand. The power cables will be laid on this layer.
- The trench will then be filled with a thick layer of clean or screened sand covering the power cables.

 A yellow plastic warning tape shall then be laid on this layer for the entire length of the cable route, followed by a soft layer of sand carefully rammed. The yellow plastic warning tape will have printed in black the following message;

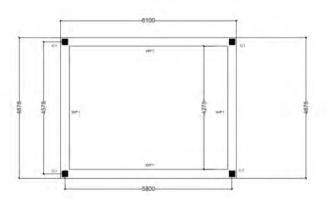
CAUTION CAUTION

ELECTRIC CABLE BELOW

- The printing will be repeated at intervals not exceeding 500mm and shall be of adequate font size as per relevant standards. The tape will be made up of polyethylene for durability and shall have a width of at least 150mm
- The filtered sand will be free from roots, debris, trash and other organic matter.
- In places where LV and MV cables share the same trench, the depth of the trench will be increased to 1100mm. Then after making a bed of 100mm thick layer of clean or screened sand (similar to LV cables), the MV cables will be laid first. The trench will then be filled with 200mm thick layer of clean or screened sand covering the MV power cables. The LV cables shall be laid on this layer and continued as described above.
- Only excavated material for trenching will be used for backfilling. If additional material required imported sand will be used, no sand will be dredged or mined for the purpose of this project.
- The trench will be filled and levelled by the contractor to the existing level prior to trenching.

3.3.14 Transformers

A transformer will be placed in each of the PV installation sites. The outdoor transformer will be placed on a concrete slab of 5 meters by 4 meters (Figure 6). The transformer will be fully enclosed. Foundation details of the transformer slab is provided below. The location of the transformer have not yet been confirmed, however if within airport all regulations pertaining Maldives Civil Aviation Authority needs to be adhered.



Foundation Details



FIGURE 6 TRANSFORMER ON CONCRETE SLAB

The transformer will be placed on a concrete slab. The following will be the basic method followed for construction of slab:

- 1. Clear and Level the required area
- 2. Add around ¾ inch gravel layer
- 3. Install achor barriers and rebar
- 4. Pour concrete, set wall or container anchors
- 5. Level the concrete
- The transformer will not be accessible to the public.
- Appropriate warning signs will be displayed outside of the transformer hut.

4 Annex 3: Council meeting Minutes

Subject:	Council Consultation regarding ARISE and solar PV installation
	locations
Date:	July 8, 2020
Location:	Online
Start Time:	10:30
End Time	11:00
Participants	Fuvahmulah City Council and PMU

AGENDA ITEMS

- Project Brief
- Survey to be disseminated to public
- Queries on the project

DISCUSSION POINTS

- A brief introduction of the project was provided and stated that the project targets to install 2MW solar PV and 2MW BESS in Fuvahmulah to ensure secure electricity. The council was also informed that the PQ for solar PV installation phase has already been published for bidders pre-qualification and the grid upgradation plans for the island and stated that ME is currently waiting for FENAKA requirement for grid upgradation and an Owners Engineer consultant hiring process is ongoing correspondingly.
- ME further highlighted that the 2MW PV installation site is in the Airport area and was selected with the consultation from Regional Airports and MoU has been signed with RA and ME. The Council highlighted that the site marked for Solar PV installation is in the tourism development area of the island and the council requires further surveying of the boundary to provide a final approval on the site selected. Additionally, the Council suggested wetland area for Solar PV installation however, ME stated that the wetland area would require extensive tree cutting due to the widespread greenery and this is against ME and WB policies.
- A brief introduction was given on the purpose of the survey and ME requested Council to share the
 survey on the Councils' Facebook page and other online community groups of the island. ME
 requested to use any other platforms that would increase the reach of the survey to its maximum.
 Council stated that they can undertake physical survey and considered it a very effective method.
- Further ME requested to coordinate with the Women Development Committees of the island to increase the reach of the survey to women as typically the number of females responding to survey deemed less.

OUTCOMES

- Council to share the survey on Council Facebook page and online community groups and physically approach the public
- Council to survey and verify the selected ARISE solar PV installation sites.

Attendees Information List:

#	Institution	Name	Designation	Email
1	Fuvahmulah City Council	Abdulla Falah Shareef	Mayor	
2	Ministry of Environment	Hamdhaan Zuhair	ESS Specialist	hamdhaan.zuhair@environm ent.gov.mv
3	Ministry of Environment	Maumoon Khalid	Project Manager	maumoon.khalid@environm ent.gov.mv
4	Ministry of Environment	Ifaadh Waheed	Communications Officer	ifaadh.waheed@environmen t.gov.mv
5	Ministry of Environment	Aminath Hanaan Mohamed	Monitoring and Evaluation Officer	aminath.hanaan@environme nt.gov.mv

5 Annex 4: Social Survey Report

5.1 Introduction and Background

5.1.1 Objectives

This report is prepared to outline the outcomes of the social survey that was undertaken for the interventions planned for Fuvahmulah City under Accelerating Renewable Energy Integration and Sustainable Energy (ARISE) project funded by the World Bank and other development partners. The key activities planned for Fuvahmulah are as follows:

- 1. Solar PV installation for 02 MW PV
- 2. Battery Energy Storage System (BESS) Installation of 04 MWH
- 3. Grid Upgradation

Solar installation will be undertaken by an investor selected through competitive bidding. While BESS installation and grid upgradation will be undertaken through an EPC contractor selected by Project Management Unit (PMU). As per the ESMF the required social and environmental assessments following screening for Solar PV installation will be undertaken by the investor. While for BESS and grid upgradation these assessments will be undertaken by PMU.

The survey was undertaken to fulfil the requirements under the 6.2.2 of the Environment and Social Management Framework (ESMF) prepared for the project and section 5.1 of the Stakeholder Engagement Plan (SEP) developed for the project.

5.1.2 Island Characteristics

Fuvahmulah City is the third largest city in the country in terms of population size, with an estimated resident population of 9873 at 2020 (Bureau of Statistics). This includes 5199 Males and 4674 Females. Fuvahmulah is one of the most isolated islands in the Maldives, it is an atoll, an island and also a city. The island is located at 73°25′40″E, 0°17′53″S and lies between the equator and the southernmost Addu atoll. Fuvahmulah is the third largest island in Maldives with a land area of 424 hectares. As described previously it has the highest point in Maldives. In terms of environmental significance, about one third of the island is comprised of protected wetlands and marshland surrounding two of the largest freshwater lakes, namely Bandaara Kilhi and Dhadimagi Kilhi, found in Maldives. These areas together with the unique thundi (sand spit) found in the island make up the Fuvahmulah Nature Park. Fuvahmulah is also famous for divers with 'Farikede Faru' being the most famous location. The dive spot is best known for an area on a rocky limestone plateau known as Thresher Point, named after two species of thresher sharks that frequent the area. Other marine life commonly seen in the area include whale sharks, ocean sunfish (Mola Mola) and oceanic manta rays (Manta birostris). The dive spot was declared protected on 4th February 2020.

5.2 Methodology

5.2.1 Data Collection

A conference call was held with the island council on 08th July 2020. In the meeting the council was requested to circulate the survey through social media groups. Importance of getting a balanced view from both genders were highlighted and the council was requested to make extra effort to attain views of women. The council highlighted that full support will be provided by the council for the survey and highlighted that adequate response can be attained from the public. The translated survey form is provided in Annex.

The council distributed the survey to public viber groups. The survey was publicized through the council official facebook page and the facebook page of the ministry as well.

Several news articles were also published promoting the survey. In this regard, articles regarding the social surveys undertaken under the project were published through the following local online news platforms:

Media Report about Community Survey on 6 islands – <u>avas.mv</u>

https://avas.mv/85484

Media Report about Community Survey on 6 islands - Public Service Media

https://psmnews.mv/71144

Media Report about Community Survey on 6 islands – <u>iru.mv</u>

https://iru.mv/171026

5.2.2 Analysis

Microsoft excel was used to analyse the data and develop the graphs for all the quantitative data collected for through the survey.

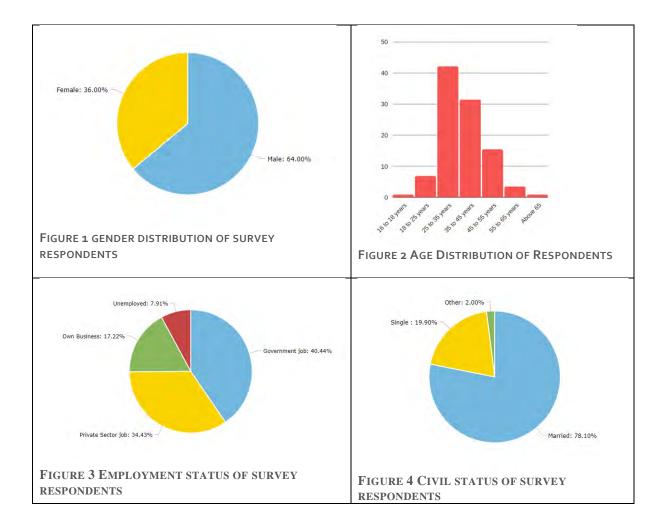
Cost of electricity per person was calculated by dividing the average bill information provided by the respondents by the number of persons in the household.

As for text analysis, on aspects in which there was significant text input from the public, word cloud analysis was done using monkeylearn online tool (https://monkeylearn.com/word-cloud/) to determine significant words and phrases used to determine public sentiment regarding the issue explored.

For rest where there is no significant data the few concerns that were raised were just collated for analysis.

5.3 Results and Discussion

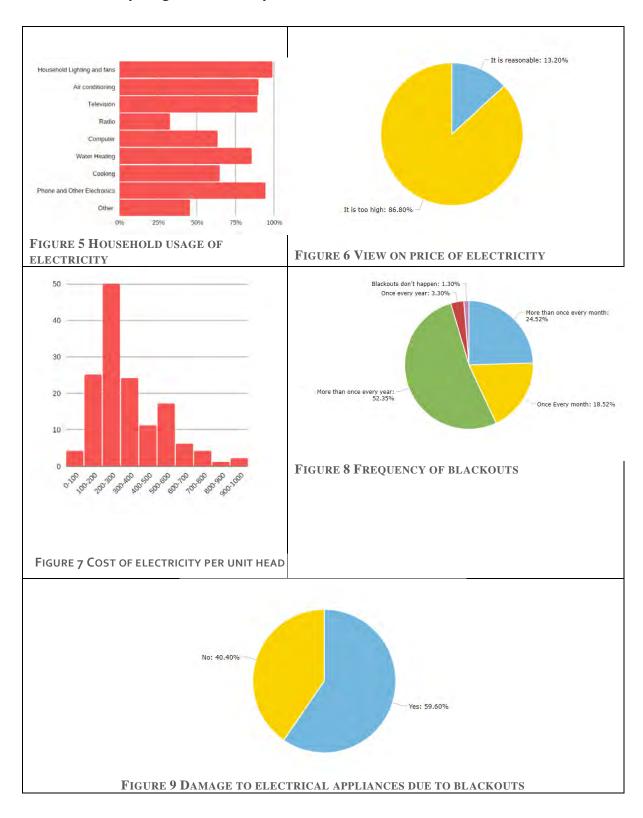
5.3.1 General characteristics



A total of 156 responses were received from Fuvahmulah for the survey. This represents around 1.6% of the resident population. Despite the efforts to involve more women by the council by distributing the survey to women specific social media groups, majority of the respondents were men with 64% of the respondents (Figure 1). Once the covid restrictions are eased, during future assessments and engagements targeted consultations with women will be undertaken as specified in stakeholder engagement plan for the project.

Majority of the respondents are youth of the island with 25 to 45 years being the dominant age group (Figure 2). 71.1 % of those who are surveyed are married figure 4. In terms of employment the majority of those who are surveyed are employed (92.09%). The distribution of government sector employees and Private sector is very even amongst the survey respondents (Figure 3).

5.3.2 Electricity usage and reliability



This section presents the results from questions 6 to 11 (Annex 1) of the survey. As seen on Figure 5 household lighting, fans, air condition, water heater, television and charging electronic devices is the main aspects to which electricity is used in the households of Fuvahmulah. In addition, it is noticeable that more than 50% of the surveyed households use computer systems and electricity for cooking (Figure 5). 86.8% of the respondents believe that

the current price of electricity is too high (Figure 6). On average per head MVR 100 to MVR 400 is spent on electricity on a monthly basis (Figure 7). Unlike some other islands that were surveyed for the project, the majority of those who were surveyed suggests that blackouts happen more than once every year (52.35%), in most other islands the dominant selection was more than once every month (Figure 8). This maybe due to power infrastructure or due to good operation and maintenance from the service provider. In terms of damage to electricial appliances 59.6% suggested that some electrical appliance have been damaged due to blackouts (Figure 9). Multiple project interventions planned, through grid upgradation, BESS system and solar PV installation will likely have a positive impact on the quality of electricity provided to the island.

5.4 Perception on the Project

This section presents the results from 12 to 19 of the survey. This section identifies public perception on the proposed project interventions.

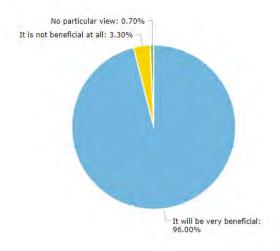


FIGURE 10 BENEFITS OF SOLAR PV

96% of those who were surveyed identified that the Solar PV installation undertaken through the project will be very beneficial (Figure 10).

Based on the text analysis that was undertaken the primary benefit that the public identified as a result of PV installation is the environmental benefits associated with Solar PV (Figure 11). As the word cloud analysis suggests that predominantly phrases like, "Environment" and "Environment Friendly" have been used by majority of the survey respondents. In addition, the other aspect that was identified through the analysis is the benefits associated with cost savings that will result because of the project (Figure 11). There is expectation from the public that cost of production of electricity and dependency on fossil fuels will decrease leading to reduced electricity bills (Figure 11). Hence, the two key reasons that the public supports this project can be summarized as below:

- 1. Inherent environmental benefits of the project
- 2. Expectation that a good change will occur to cost of electricity

As electricity is provided by a huge fuel subsidy the aim of the government is to reduce this subsidy through projects like this with the long-term aim of reducing the price of electricity. An immediate change in price in electricity may not occur as a result of the project, thus through the various communications undertaken through the project this needs to be clearly highlighted. Moreover, education awareness programs can be undertaken to show the environmental benefits that occur as a result of the project.

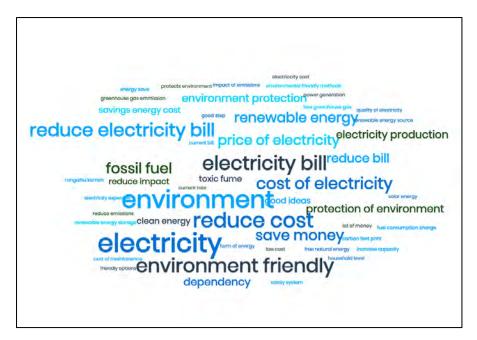


FIGURE 11 RESULTS OF THE WORD-CLOUD ANALYSIS UNDERTAKEN FOR FUVAHMULAH SOLAR PV

Regarding grid upgradation works again the majority of the respondents, 92.7%, identified that this will be a beneficial activity (Figure 12). The main reason as identified through text cloud analysis include resolution of voltage drop issues and the expectation that the electricity bill will be reduced as a result of the project (Figure 13). Many respondents also highlighted that the current grid of Fuvahmulah is very old and in need for upgradation (Figure 13).

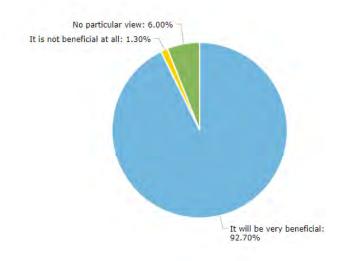


FIGURE 12 BENEFITS OF GRID UPGRADATION

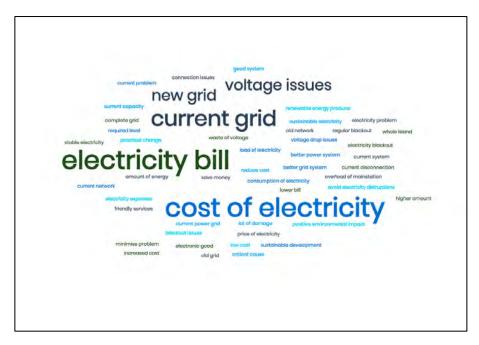


FIGURE 13 RESULTS OF WORD CLOUD ANALYSIS UNDERTAKEN FOR FUVAHMULAH, GRID UPGRADATION

The next question in the survey is regarding the location of Solar PV installation. 75.50% of those who were surveyed were happy with the location of the PV installation site and 18.50% of individuals did not have any view on the location (Figure 14). Only 6% of the survey respondents were not happy with the location. As the sample is not big enough text analysis was not undertaken for these responses. Instead every concern raised is listed below and response the concern addressed (table 1).

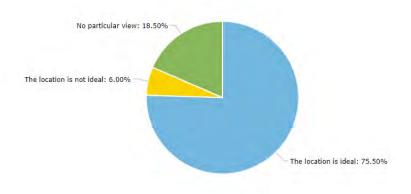


FIGURE 14 PERCEPTION REGARDING SOLAR PV INSTALLATION LOCATION

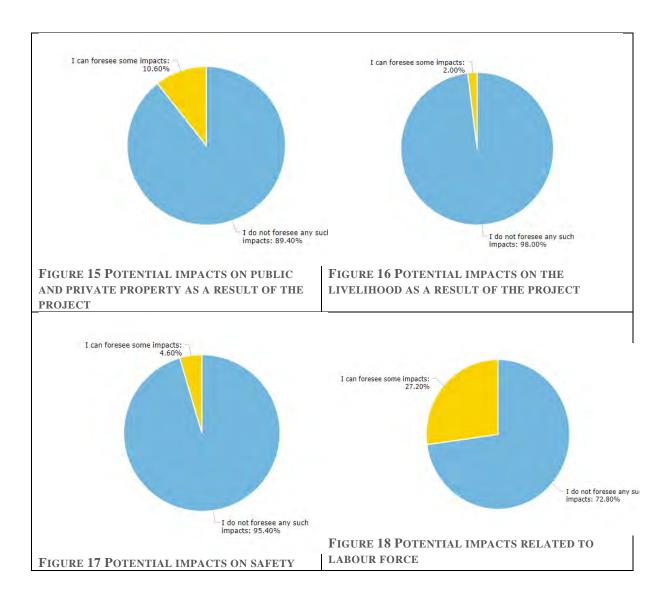
TABLE 1 RESPONSES TO ISSUES RAISED REGARDING LOCATION

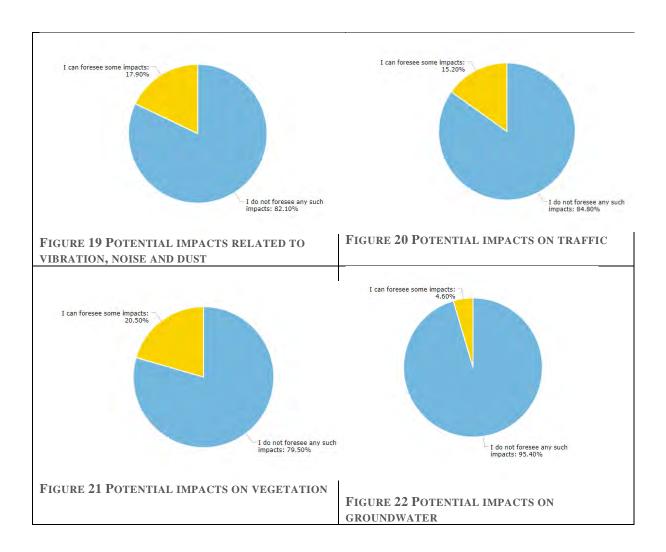
Issue Raised	Response to the concern	
Can use the area for some other purpose	This project requires significantly large areas,	
Better use areas like stadium roof	difficult to attain suitable roofs that are in good	
	condition for this purpose.	
Will hinder the expansion and development of	The area allocated cannot be used for any other	
airport	purpose as it is very close to the runway. The areas	
	were allocated by regional airports who operates the	
	airport in a such a way it does not hinder long term	
	development plans of the airport.	

It should not limit to only one place! It should be allowed in house roofs and benefit house holds not only the Electricity service provider and their grid.	Households will still be able to install their own solar PV through the net metering system. This project is a utility scale project.
Glare that may cause to the flights maybe a safety hazard	The Solar Panels will be placed at an angle such that glare will not be an issue. A glare assessment will be done. Maldives Civil Aviation Authority have given conditional approval to undertake the works provided that glare assessment is done.
Fuvahmulah land is scarce, be more innovative while using land	Due to this scarcity other locations were not considered. Due to proximity to runway this land cannot be utilized for any other purpose.
There are much more suitable places to install the Panels, such as wetlands, and beach side	These areas of Fuvahmulah are Protected Areas and the ground condition is not ideal in the wetland for PV installation. These areas were considered however due to theses reasons these areas were not seen as the most ideal.
Can impact Vashoveyo Protected Historical site. An ancient circular bath with stone steps. This stone pool reveals great craftsmanship in the cutting of porites coral stone (hiriga) by the locals.	The Panels will be installed on the airport side of the fence, the protected area is outside the airport zone.
There are better places than this.	Above responses cover this aspect

5.5 Perception on Environment and Social Impacts

This section looks into the perception of the public in relation to potential environmental and social impacts related to the project. It relates to question number 20 and 36 of the survey. Figures below present the outcomes of the survey.





As can be seen from the graphs the public do not foresee significant major negative impacts to arise because of this project. Of the few that raised concerns the table below summarizes the issues raised by the survey respondents for each of the impacts surveyed.

Aspect	Raised Issue or Concern
Impacts on property	No specific issue raised
Impacts on livelihood	No specific issue raised
Impacts on Safety	 Three respondents highlighted that it is too close to the runway and this may cause glare issues and other safety issues One respondent highlighted that the installation site is close to Vashoveyo protected site
Impacts of labour Force	 Three respondents highlighted the importance of involving locals in the labour force Two respondents highlighted the risk of Covid19 transferring to the island through the labour force Two respondents highlighted that issues may arise if labour force is not appropriately supervised

Aspect	Raised Issue or Concern	
Impacts on noise, vibration and dust	 One respondent raised the issue of dust, as it involves concrete works One respondent highlighted damage Vashoveyo historical area as a potential concern Damage to buildings caused due to vibration was an issue raised by one of the respondents 	
Impacts on traffic	Two respondents highlighted that the road next to the airport is a busy road so disruptions to traffic might occour	
Impacts on vegetation	 Seven respondents highlighted that trees need to be cleared for the purpose of the project One respondent highlighted that need to give compensation for the removed trees One respondent highlighted concern that vegetation from coastal zone may have to be removed 	
Impacts on groundwater	No specific issues raised by any of the respondents	

When preparing the required environmental and social assessments for various components of the project these aspects need to be investigated and appropriate mitigation measures identified. Some preliminary mitigation measures are identified in the table below:

Impacts	Mitigation Meausres		
Glare impacts of Solar PV	 Glare assessment will be undertaken and approvals will be attained from Maldives Civil Aviation Authority 		
Impacts on Vashoveyo historical protected site	 No works will be undertaken within the boundary of the protected site All works will be undertaken within airport boundary No piling works will be undertaken as part of the project The panels will be mostly at ground level as airport site, thus deep foundation will not be required. 		
Involvement of Locals in the labour force	 Local staff of Fenaka will be involved in operation and maintenance of BESS Exposure visits and awareness campaigns undertaken for locals. Locals staff from Fenaka will be involved in E and S inspection during construction and operation phase. Investors that install solar PV will be asked to propose how they plant to employ and utilize local staff during operation and maintenance phase 		
Dust impacts	 Concrete mixing and other such works will be undertaken away from residential areas Ground will be wetted continuously to minimize dust impacts. 		

Impacts	Mitigation Meausres		
Vibration impacts on buildings	 No piling will be undertaken as part of the project. Only pad footings will be installed. No deep foundation required as the panels will be at or near ground level as close to the runway 		
Noise impacts on households	 Working hours of the contractors will be restricted to day hours from morning 06 to evening 06. Works that involve significant noise not expected to be undertaken as part of the project. 		
Traffic impacts	 ✓ If the any road is to be closed the following mitigation measures will be observed: ✓ Road closures will be coordinated with police and the council. ✓ Appropriate safety signs will be installed. ✓ Aim to finish construction works as per the schedule. 		
Vegetation impacts	 Only vegetation that needs to be removed for the purpose of the project will be removed. Vegetation in the coastal zone identified as 20m from the shore will not be removed as part of the project. 		

5.6 Conclusion

Based on the survey results, overall it can be seen that the public of Fuvahmulah is very keen and positive regarding the project. With more than 90% of the surveyed public believing that the interventions planned under the project are beneficial. The text analysis done identified inherent environmental benefits of Solar installation and expectation for reduction in cost of electricity as the main benefits. As for grid upgradation the main benefits identified by the public was associated with resolution of voltage issues and reduction in cost of electricity.

In terms of location, 75.50% of the survey respondents are happy with the location, the concerns raised by the few can be appropriately addressed via mitigation measures. In terms of impacts, no major concerns were raised by the public, as for all the aspects raised majority of the public identified that there is no major impact or issue. The few impacts identified by some of the respondents related to safety due to airport, proximity to Vashoveyo protected site, impacts of dust and vibration and impacts on vegetation. All these potential impacts can be managed by proper mitigation measures.

5.7 Annex: Translated google form

Translation of Google Form

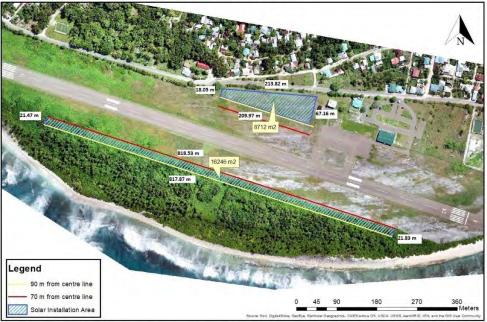
Introduction and Background

This Google form is to attain public views regarding the Solar PV Installation, Grid Upgradation and Battery Installation at (island name) through Accelerating Renewable Energy Integration and Sustainable Energy (ARISE) Project. ARISE project is funded by Word Bank and implemented by Ministry of Environment.

Disclaimer: The views and information provided in this survey will be kept confidential. Only compiled information will be used for data analysis.

Location of Solar PV Installation at (island name)

Fuvahmulah Airport



Note: height of the panels will be maintained within transitional slope and as per the approval of regional airport:

3D Visual of the location at which solar PV is installed



Brief description of the construction activities that will be undertaken under each of the activities planned:

- 1. Solar PV Installation: Solar panel will be installed on ground mounted structures; the footing will be made of concrete. The work area will be closed off and proper demarcations will be placed during the construction phase. Construction is likely to take around 06 months.
- 2. Grid Upgradation: Grid Upgradation will involve cable laying on roads as the main component. Moreover, transformers will also need to be placed in certain location. Roads may need to be closed through council approval for a period of time, only roads where works are undertaken will be closed and appropriate traffic management will be undertaken by talking to police and council. Transformers will be placed in locations that are fenced out and protected with relevant safety signs so as to protect the public. It is not envisioned that private property will need to be used for this purpose. This work is likely to take a maximum of three months.
- 3. Battery Energy Storage System: This system will be most ideally placed within the powerhouse footprint, even if outside (depending on space) it will be placed in a designated location which will be enclosed with proper safety signage. Installation is likely to be completed within a month.

Part 1: General Information

- 1. Gender
- (a) Male
- (b) Female
- 2. Age
- (a) 18 and 25 years
- (b) 25 to 35 years
- (c) 35 to 45 years
- (d) 45 to 55 years
- (e) Above 55
- 3. Marital Status
- (a) Married
- (b) Single
- (c) Divorced
- 4. Number of Children

......

	5.	Employment Status
		Government job
		Private Sector job
	` /	Own Business
	(d)	Unemployed
	6.	Number of persons in the household
Par	rt 2:	Electricity Usage and Reliability
	7.	Electricity is used in your household to which of the following activities (please choose all activities to which you use the electricity) (a) Household Lighting and fans (b) Air conditioning (c) Television (d) Computer (e) Radio (f) Water Heating (g) Cooking (h) Homebased livelihood activities
	8.	Average monthly expenditure spent on electricity at household
	9.	What is your view on the electricity expenditure per month? (a) It is reasonable (b) It is too high
	10.	Usually blackouts happen in the household
		(a) Once Every month
		(b) More than once every month
		(c) Once every year
		(d) More than once every year
		(e) Blackouts don't happen
	11.	Have any electrical appliances been negatively impacted as a result of blackouts (a) Yes(b) No
Pai	rt 3:	Perceptions on the Project
	12.	What is your view on the solar PV installation in your island (a) It will be very beneficial (b) It is not beneficial at all
		(c) I have no particular view on this
	13.	If you answered that it is very beneficial in question 10, then please briefly identify the reason for this

14. If you answered that it is not beneficial in question 10 please briefly identify the reason for this

••••	
15.	What is your view on the Grid Upgradation in your island (a) It will be very beneficial (b) It is not beneficial (c) I have no particular view on this
16.	If you answered that it is very beneficial in question 15 the please briefly identify the reason for this
17.	If you answered that it is not beneficial in question 15 please briefly identify the reason for this
(a) (b)	What is your view on the location in which the PV panels are proposed to be installed The location is ideal The location is not ideal I have no particular view on this
19.	If you answered the location is not ideal in question16 briefly state the reason for this
20.	Do you foresee any property damages that may occur as a result of this project? negative s (a) I do not foresee any such impacts (b) I can foresee some impacts
21.	If you answered I can foresee some impacts in question 20 could you briefly describe the impacts
22.	Do you foresee that the project may negatively impact your livelihood? (a) I do not foresee any such impacts (b) I can foresee some impacts
23.	If you answered I can foresee some impacts in question 22 could you briefly describe the impacts
24.	Do you foresee any negative safety issues that may arise as a result of this project? (a) I do not foresee any such impacts (b) I can foresee some impacts
25.	If you answered I can foresee some impacts in question 24 could you briefly describe the impacts

.....

26.	Do you foresee any negative impacts related to labor force that may occur as a result of the project? (a) I do not foresee any such impacts (b) I can foresee some impacts
27.	If you answered I can foresee some impacts in question 26 could you briefly describe the impacts
28.	Do you foresee any negative impacts related to dust, noise or vibration that may occur as a result of the project? (a) I do not foresee any such impacts (b) I can foresee some impacts
29.	If you answered I can foresee some impacts in question 28 could you briefly describe the impacts
	Do you foresee any negative traffic impacts that may occur as a result of the project? (a) I do not foresee any such impacts (b) I can foresee some impacts
	If you answered I can foresee some impacts in question 30 could you briefly describe the impact
32.	Do you foresee any negative impacts on vegetation that may occur as a result of this project? (a) I do not foresee any such impacts (b) I can foresee some impacts
33.	If you answered I can foresee some impacts in question 32 could you briefly describe the impact
34.	Could you foresee any negative impacts on ground water that may arise as a result of this project? (a) I do not foresee any such impacts (b) I can foresee some impacts
35.	If you answered I can foresee some impacts in question 34 could you briefly describe the impact
36.	If you could foresee any other negative impacts as a result of this project please describe briefly below

6 Annex 5: Approval from Civil Aviation Translation

Maldives Civil Aviation Authority.

11th Floor, Velaanaage, Ameeru Ahmed Magu, Male', 20096, Maldives

Ref Number: 1/2020/438/E-201

To: Dr. Hussain Rasheed Hassan, Minister of Environment

With reference to your Ministry's letter number: 4/2020/201/ASPIRE-438, please note;

This Authority has no objection to constructing solar panels under the Accelerating Renewable Energy Integration and Sustainable Energy (ARISE) Project, in accordance with this Authority's regulations on obstacle limitation surfaces, outside 70 meters from the runway strips of the Airports at Kulhudhuffushi and Fuvahmulah.

Please note that the Panels shall be adjusted accordingly after construction, upon any report of an issue with operation of a flight due to reflectivity. Also, please share with us the assessment report on the impact of the panels to the operation of flights.

With Respect,

22 Zulhijja 1441

12 August 2020

Sincerely,

[Signature]

Fathimath Ramia,

Director, Air Navigation & Aerodromes

Ministry of Environment,

Male', Rep. of Maldives

Copy to: Regional Airports

This is a true and accurate translation of its Original. Translated by:

Hassan Shiyam Mohamed,

Legal Specialist

ASPIRE Project, Ministry of Environment.

31st August 2020



7 Annex 6: Approval From Council Translation

Secretariat of the Fuvahmulah City Council.

Fuvahrnulah, republic of Maldives

Ref Number: 4/2020/438/LID-468.

To: Minister of Environment Dr. Hussain Rasheed,

With reference to the letter number: 10/2020/468/ASPIRE-438, dated 12th July 2020, please note;

RE: ACCELERATING SUSTAINABLE PRIVATE INVESTMENT IN RENEWABLE ENERGY (ASPIRE)

Please find with the attached map, the area showing 90 meters from the midpoint of the airstrip of the run way, after having surveyed the areas marked in the map forwarded with the referenced letter.

Please note that the land adjacent to this area (south east side of the airport) has been designated for tourism development.

With Respect,

24 Zulgaidhaa 1441

15 July 2020

Sincerely,

[Signature & Seal]

Abdullah Falah Shareel.

Mayor

Ministry of Environment,

Male', Rep. of Maldives

This is a true and accurate translation of its Original. Translated by:

Hassan Shiyam Mohamed,

Legal Specialist

ASPIRE Project, Ministry of Environment.

31" August 2020



8 Annex 7: MOU signed with Regional Airports



THIS MEMORANDUM OF UNDERSTANDING (the "MoU") is made on the 1st Day of August, 2019

BETWEEN:

MINISTRY OF ENVIRONMENT of the Government of Republic of Maldives, having its office at Green Building, Handhuvaree Hingun, Maafannu, Male', 20392 in the Republic of Maldives (hereinafter referred to as "ME").

And:

REGIONAL AIRPORTS, MINISTRY OF TRANSPORT AND CIVIL AVIATION, of the Government of Republic of Maldives, having its office at 11th Floor, Velanaage, Male' City, Republic of Maldives (hereinafter referred to as the "Site Owner").

(Collectively hereafter referred as "Parties")

WHEREAS:

- A. ME is desirous of executing a Memorandum of Understanding for commitment on mutual cooperation and support between Government Agencies, State Owned Enterprises and such other stakeholders necessary for the successful execution of Project(s) (as defined hereunder) carried out by or in connection with ME on behalf of the Government of Maldives (GoM), for the successful implementation of National Government Policies related to Energy; and
- B. GoM, represented by ME with the support of STRATEGIC CLIMATE FUND and the INTERNATIONAL DEVELOPMENT ASSOCIATION (IDA) has initiated a project in the Maldives titled Accelerating Sustainable Private Investment in Renewable Energy (herein referred to as "the Project" or ASPIRE), whereby private investors are invited to develop solar Photovoltaic (PV) systems on identified Site(s); and
- C. For the implementation of the Project, ME and the Site Owner has mutually identified Site(s) at the domestic airports under the jurisdiction of the Site Owner to develop solar PV system in accordance with Project Framework Documents (as defined hereunder);
- ME and Site Owner desire to execute this MoU for mutual support and cooperation in the successful implementation of the Project.

NOW THEREFORE, the Parties agree as follows;

- Unless the context otherwise requires, in this MoU the following terms shall carry the meanings as set forth below;
 - 1.1 "Applicable Law" means any and all local policies, statutes, laws, regulations, ordinances, rules, rulings, judgements, orders, decrees, Authorizations, licenses or other governmental requirements or restrictions or any interpretation or administration of any of the forgoing, in effect at the time of entering into this MoU or shall come in to force in the future, in the jurisdiction of Republic of Maldives.
 - 1.2 "Authorizations" means permits, approvals or licenses required for the execution of the Project(s).

- 1.3 "Donor" means International Development Association of World Bank.
- 1.4 "GoM" means Government of Maldives constituted under the Constitution of Maldives and shall include all the ministries, departments, authorities, agencies and persons thereto.
- 1.5 "Government Agencies" means Ministry of Environment, Maldives Energy Authority, other government ministries, departments, State Owned Enterprises, statutory bodies and regulatory bodies with any jurisdiction over the implementation of the Project(s) and involved in the provision of Energy, and protection of the Environment under Applicable Law in the territory of the Republic of Maldives.
- 1.6 "GRM" means the Grievance Redress Mechanism prepared as may be agreed between the Parties for the purpose of resolving social issues or grievances arising out of or in connection with the Project Framework Documents.
- 1.7 "Investor(s)" means local and international private parties procured by GoM through ME or Ministry of Finance, to execute the Project.
- 1.8 "ME" means Ministry of Environment and shall include the Maldives Energy Authority administered under ME and other departments, authorities, agencies, representatives and persons thereto.
- 1.9 "Project" means ASPIRE, and any phase or sub-projects thereof.
- 1.10 "Project Framework Documents" means all bid documents, letters of tender, Agreements, and all such other documents and communications related to the Project.
- 1.11 "Site(s)" means the roof-top(s) and/or the terraces of the building(s) and such other public spaces mutually identified by the Parties in the domestic airports under the jurisdiction of Site Owner to be used for the purpose of Project. The locations, areas and dimensions are more fully described in the <u>ANNEXURE I</u> hereto.
- 1.12 "Site Agreements" means any such legal agreements executed to provide a valid and binding leasehold interest in, or an easement, right-of-way, license, or other right in favor of the Investor to use the Site(s) in order to develop the Project.
- Parties recognize that the successful implementation of the Project is a collective responsibility of GoM and the parties to the Project Framework Documents, and the Parties further acknowledge that ensuring the necessary Site(s) for Investor(s) is critical for the successful implementation of the Project, and to that end;
 - 2.1 Site Owner hereby undertakes to;
 - 2.1.1 enter in to Site Agreement(s) with the Investor(s) in order to obtain the Site(s) for the implementation of the Project, under the terms and conditions agreeable to the Parties; and
 - 2.1.2 utilize any fees acquired through the Site Agreement(s) for the benefit of the Fuvahmulah Island community, as maybe agreed between the Parties;
 - 2.1.3 provide necessary support in facilitating adequate resolution of issues or disputes arising out of or in connection with the Site Agreements and in the maintenance of Site(s), in accordance with the provisions of Project Framework Documents and GRM; and





- 2.1.4 fully comply with the provisions of the Site Agreement(s), and carryout such actions, without any undue delay, as maybe required by ME or any other party to the Project Framework Documents to enable such parties and GoM to comply with the Project Framework Documents in the performance of their obligations thereunder; and
- 2.1.5 fully cooperate with ME, the Investor(s) and such other parties to the Project Framework Documents where necessary, upon any reasonable request by such party in the performance of their obligations under the Project Framework Documents; and
- 2.1.6 not to carry out any communications, in writing or otherwise, which is related to or which shall have an adverse impact on the Project, with Donor, Investor(s), Government Agency, any other party to the Project Framework Documents, or any other third parties, unless such communications are made after consultation with and acquiring the consent of ME; and
- 2.1.7 keep ME informed of any and all communications related to, or which shall have an impact on the Project, exchanged between Site Owner and the Donor, Investor(s), Government Agency, any other party to the Project Framework Documents, or any other third parties; and
- 2.1.8 disclose to ME such other information related to the Project, without delay, upon any reasonable requests made by ME from time to time; and
- 2.1.9 carry out such actions on its part to enable the parties to the Project Framework Documents to obtain any and all Authorizations required for the execution of the Project under the said Documents.

2.2 ME hereby undertakes to;

- 2.2.1 provide necessary support in facilitating adequate resolution of issues or disputes arising out of or in connection with the Site Agreement(s) and in the maintenance of Site(s), in accordance with the provisions of Site Agreement(s), the GRM and other Project Framework Agreements; and
- 2.2.2 ensure that no costs arising out of or in connection with the Project shall be borne by the Site Owner, during the subsistence of the Site Agreement(s).
- 3 This MoU shall be effective from the date above mentioned and shall continue in full force unless terminated by either Party upon providing reasonable written notice to the effect or upon determination of the Site Agreement(s), as specified therein.
- 4 The Parties shall appoint a person(s) as a focal point in their organization for the implementation of this MoU and shall inform one another of such appointment.
- 5 All communications pursuant to this MoU, unless otherwise agreed, shall be exchanged in writing and delivered by person or via Government E-letter Management System (GEMS), email or legible facsimile transmission to the addresses set forth below, or to such other addresses, email or telefax numbers either Party duly inform in writing from time to time.

For ME

Name: Mr. Ajwad Musthafa Designation: Permanent Secretary Address: Green Building,

Handhuvaree Hingun,

Maafannu, Male', 20392, Republic of Maldives

Email: ps.unit@environment.gov.mv

Fax: +960 3018301

For the Site Owner

Name: Saamee Ageel
Designation: Director General
Address: Regional Airports,

Ministry of Transport and Civil Aviation,

11th Floor, Velanaage, Male', Republic of Maldives

Email: saamee.ageel@airports.gov.mv

Fax:

- 6 Any amendments to this MoU shall be in writing and as may be agreed between the Parties. The Parties may under mutual agreement include additional Site(s) to ANNEXURE I hereunder from time to time through an Addendum to this MoU. The Parties shall ensure that such amendment to this Agreement shall not adversely impact the implementation of the Project.
- 7 Any issues or disputes arising out of, relating to, or in connection with this MoU shall be resolved through amicable negotiations among executives or management of the Parties appointed by the Parties for the purpose.
- 8 Parties hereby agree that it is their intention that this MoU shall be executed and delivered in good faith between the Parties and to the best interests of GoM and that if, either Party believes that the other Party is operating in breach of this MoU, or to the detriment of the interests of GoM, the Parties will use their best efforts to agree on such action as may be necessary to amicably remedy such breach or actions.
- 9 The Parties agree that they will hold in confidence the provisions of this MoU, all information, documentation etc., which comes to their knowledge in the course of implementing this MoU (the "Confidential Information").
- 10 The Parties agree not to disclose any Confidential Information without the other Party's prior written consent provided that the Confidential Information may be disclosed to any governmental or regulatory authority requiring such disclosure under law.
- The Parties agree not to publicize at any time, including making public announcements or press statements or issuing press releases of any kind or release any information related to or about this MoU without the other Party's prior written consent.



12 This MoU shall be governed by and construed in accordance with the laws of Republic of

IN WITNESS THEREOF, the parties hereto, acting through their duly authorized representatives have caused this Memorandum of Understanding to be signed in MALE' CITY on the 1st day of

For and on behalf of ME

In the Presence of:

Name:

Designation:

Dr. Hussain Rasheed Hassan

Minister of Environment

ID Card Number: A093600

Name: Hassan Shiyam Mohamed

Date:

August 1

Signature & Seal

Signature

For and on behalf of Site Owner

Name: Saamee Ageel

Designation: Director General

Date: August 1st , 2019

In the Presence of:

Name:

ID Card Number:

Signature & Seal

Signature

9 Annex 8: Grievance Redress Mechanism of the project

It is important to have an avenue for any affected persons to raise their concerns regarding the project and such issues addressed promptly. For this purpose, a grievance redress mechanism becomes integral part of stakeholder engagement process. The mechanism needs to take into special consideration vulnerable groups and how easy access to the grievance mechanism is ensured to such parties. A three-tier system is defined to ensure a fair process.

The GRM information will be given to the stakeholders during the project consultative meetings. Furthermore, the GRM will be displayed in council notice board, website and a notice board highlighting the process will be installed in each project site.

Tiers of	Nodal Person for	Contacts, Communication and	Timeframe to
Grievance	Contact	Other Facilitation by Project	address
Mechanism			grievance
First Tier: Site	A person	• In the ESP or IPP or Contractor	14 working days
level	designated for the	offices and the project site,	
Contractor	task need to be	there will be an Information	
(During	identified for the	Board providing details of the	
Construction	purpose by IPP and	Grievance redress mechanism	
phase)	Electricity Service	listing the names and contact	
Independent	Provider.	telephones/emails.	
Power Producer		Grievances can be registered by	
(IPP) (for solar) /		contacting the designated	
Electricity Service		person through phone/email or	
Provider (ESP)		by submitting a letter of	
(for battery and		complaint or by filling a Tier-1	
grid) (During		complaint form. The Tier-1	
Operation Phase)		form must be available online	
		on the websites of the IPP or	
		ESP or Contractor, Ministry of	

- Environment (ME) and from the front office counters of the respective offices. (note PMU of ME should supply the form to respective parties).
- For those who cannot properly write, a staff will assist in filling the complaint form and get it signed by the aggrieved party.
- A formal receipt of the complaint will be provided to the aggrieved party.
- The IPP/ESP/Contractor will screen the grievance to determine whether the grievance is related to ARISE project or not.
- If it is related to the project, the aggrieved party will be informed in writing (copied to ME) how the case will be processed as per this grievance redress mechanism. This should occur within 03 working days of receiving the complaint. If the aggrieved party is unable to read (for whatever reason) the issued letter should be read to the person in presence of a witness and the witness should declare their witness to this event.
- Alternatively, if it is not related to the project, the aggrieved party will be informed that it is

not related to the project in writing (copied to ME) and will inform how the case will be handled. This communication will occur within 03 working days of receiving the complaint. If the aggrieved party is unable to read (for whatever reason), the issued letter will be read to the person in presence of a witness and the witness should declare their witness to this event.

- Where the grievance is related to the project, the IPP/ESP/Contractor will come up with a solution either by (i) discussing internally; (ii) joint problem solving with the aggrieved parties, ME and Island Council or; (iii) a combination of both options.
- ommunicate the final decision in writing, in terms how the grievance was handled to the aggrieved party within 14 working days of receiving the complaint. If the aggrieved party is unable to read (for whatever reason) the issued letter should be read to the person in presence of a witness and the witness should declare their witness to this event.

		•	The aggrieved party must acknowledge the receipt of decision and submit their agreement or disagreement with the decision within 10 days. If no acknowledgement is submitted from the aggrieved party then the decision will be considered as accepted. If the grievance is not resolved to the satisfaction of the aggrieved party within 14 working days of submission of the grievance to tier 1 then the aggrieved party may notify local council in writing, of the intention to move to tier 2.	
Second Tier: Local Council (Island or City Council or any other party which performs such a function)	Local Council will be the second point of contact. Designated contact persons should be established within the Council with a designated contact number.	•	Where the aggrieved party is not happy with the outcome of the decision by the IPP/ESP/contractor or where the aggrieved party is of the view that the council is not capable of justly solving the issue or where the grievance is not resolved within 14 working days the grievance can be upgraded to tier 2. In the council office and the project site there will be an Information Board providing details of the Grievance redress mechanism listing the names and contact telephones/emails. Grievances can be registered by contacting the local council	14 working days

directed contact person(s) or by submitting a letter of complaint addressed to the Mayor or Council president or by filling a Tier 2 Complaint Form. The Tier-2 form must be available online on the websites of the Island Council, Ministry of Environment (ME) and from the front office counters of the respective offices. (note PMU of ME should supply the form to respective parties).

- For those who cannot properly write, a staff will assist in filling the complaint form and get it signed by the aggrieved party.
- A formal receipt of the complaint will be provided to the aggrieved party.
- The aggrieved party will submit a copy of the decision from tier 1 and the letter submitted raising their disagreement to decision where the reason for upgrading to tier 2 is the disagreement with the decision from tier 1.
- The aggrieved party will submit a copy of the grievance form submitted through tier 1 or the grievance letter submitted to council, where the reason for upgrading to tier 2 is due to lack of response from the IPP/ESP/Contractor.

- The council will screen the grievance to determine if the issues and concerns raised in the complaint falls within the mandate of the project.
- If it is related to the project, the council will inform the aggrieved party in writing (copied to ME) how the case will be processed as per this grievance redress mechanism. This should occur within 03 working days of receiving the complaint. If the aggrieved party is unable to read (for whatever reason) the issued letter will be read to the person in presence of a witness and the witness should declare their witness to this event.
- Alternatively, if it is not related to the project, the council will inform the aggrieved party that it is not related to the project in writing (copied to ME) and will inform how the case will be handled. This communication will occur within 03 working days of receiving the complaint. If the aggrieved party is unable to read (for whatever reason), the issued letter will be read to the person in presence of a witness and the witness should

- declare their witness to this event.
- Where the grievance is related to the project, the council will come up with a solution either by (i) discussing within the council; (ii) joint problem solving with the aggrieved parties, ME, ESP and the contractor/IPP or; (iii) a combination of both options.
- The council will communicate the final decision in writing, in terms how the grievance was handled to the aggrieved party within 14 working days of receiving the complaint. If the aggrieved party is unable to read (for whatever reason) the issued letter will be read to the person in presence of a witness and the witness should declare their witness to this event.
- The aggrieved party must acknowledge the receipt of decision and submit their agreement or disagreement with the decision within 10 days.
- If no acknowledgement is submitted from the aggrieved party then the decision will be considered as accepted.
- If the grievance is not resolved to the satisfaction of the

Third Tier: Ministry of Environment and Energy	ME will forward the grievance to the Project Management Unit (PMU) of the Ministry. A dedicated number should be allocated to	aggrieved party within 14 working days of submission of the grievance to tier 2 then the aggrieved party may notify ME, in writing, of the intention to move to tier 3. • Where the aggrieved party is not happy with the outcome of the decision by the council or where the aggrieved party is of the view that the council is not capable of justly solve the issue or where the grievance is not resolved within 14 working days the grievance can be upgraded to tier 3. Grievances can be registered by contacting ME (directed to the contact person(s) or by submitting a letter of complaint addressed to the Minister of Environment or by filling a Tier 3 complaint form. • For those who cannot properly write, the ME staff will fill a complaint form and get it signed by the aggrieved party. • A formal receipt of the complaint will be provided to the aggrieved party. • The aggrieved party will submit a copy of the decision from the council and the letter submitted to council raising their disagreement to decision where the reason for upgrading tier 2 is	14 Working Days
--	---	--	-----------------

- the disagreement with the council decision.
- The aggrieved party will submit a copy of the grievance form submitted to council or the grievance letter submitted to council, where the reason for upgrading to tier 2 is due to lack of response from the council.
- Ministry will forward all the grievances related to the project to the Project Management Unit.
- PMU will screen the grievance to determine if it is related to the project.
- If it is related to the project PMU will inform the aggrieved party in writing how the case will be processed as per this grievance redress mechanism. This should occur within 03 working days of receiving the complaint. If the aggrieved party is unable to read (for whatever reason) the issued letter should be read to the person in presence of a witness and the witness should declare their witness to this event.
- Alternatively, if it is not related to the project, PMU will inform the aggrieved party that it is not related to the project in writing and should inform how the case will be handled. This

- communication should occur within 03 working days of receiving the complaint. If the aggrieved party is unable to read (for whatever reason) the issued letter should be read to the person in presence of a witness and the witness should declare their witness to this event.
- Where the grievance is related to the project, the PMU will come up with a solution either by (i) Discussing in the project steering committee; (ii) joint problem solving with the aggrieved parties, the council, Energy Service Provider and the contractor/IPP (iii) undertaking site visits and holding onsite discussions or; (iii) a combination of all these options.
- The PMU will be responsible to ensure that there is no cost imposed on the aggrieved person, due to the grievance mechanism at the third tier.
- ME will communicate the final decision in writing, in terms how the grievance was handled to the aggrieved party within 14 working days of receiving the complaint. If the aggrieved party is unable to read (for whatever reason) the issued letter should be read to the person in

	presence of a witness and the witness should declare their witness to this event. • The aggrieved party must acknowledge the receipt of decision and submit their agreement or disagreement with the decision within 10 days. • If no acknowledgement is submitted from the aggrieved party then the decision will be considered as accepted.
--	---

In addition to the system established through the project, legal mechanisms are available for any aggrieved party if they are to pursue that option. In such cases, established legal practice as per the laws of the country will be followed. Moreover, if any request for information is made through RTI, the set procedure established under the act will follow and the information officer identified by the Ministry will attend to it, if a request is made to ME.

At the project offices (ME, ESP, IPP and Island Council) the information on the focal points responsible for implementation of this GRM needs to be displayed in the notice board and also on social media platforms in the following format:

Description	Contact details
Company:	
To:	
Address:	
E-mail:	
Website:	
Telephone:	

10 Annex 9: Indicative Mitigation Plan For the Identified Risks

Aspect	Indicative Mitigation Measures
Vegetation Removal and levelling	 Where trees and palms fall within the project footprint, option to relocate any trees and palms should be considered first. If relocation is not feasible due to status of the tree/palm (for example palms that are too old and unlikely to survive elsewhere) or due to lack of available space to replant for every tree/palm removed two trees /palms need to be planted at a location identified by the city council. No vegetation within the 20 m coastal zone should be removed for the purpose of the project. No protected trees should be removed as part of the project. The levelling works should be undertaken as per the requirements of the airport operator. For the cable laying ensure that preexisting levels are maintained. If any outer road tar surfaces are cut, it needs to be resurfaced to preexisting levels.
Storage and use of hazardous chemicals	Any chemicals, fuels, waste oil and hazardous waste should be handled and transported carefully. All such chemicals and wastes should be stored and transported in sealed containers. Such chemicals and wastes should be stored in concrete hard surfaces to prevent impacts through any leakages.
	 All hazardous materials need to be stored ideally outside of the airport boundary. Stored containers should be regularly inspected to identify any leakages. The storage for any hazardous material and any refueling activities should be undertaken outside the 20m Environmental Protection Zone of the island. All vehicle/machinery and equipment operation, maintenance and refueling will be carried out in such a fashion that spillage of fuels and lubricants does not contaminate the ground. All activities should be undertaken in presence of an experienced supervisor. Chemical protective gloves, goggles, masks and safety shoes need to be worn when handling any hazardous material.
Transport, handling and Storage of Solar PV	 Mechanical equipment (forklift) should be used when handling the containers with PV Panels during transport. When moving packaged boxes to construction site, forklift should be used. Transport should be coordinated with island council and Police. If opening the box outside, please avoid rainy conditions. The rain will soften the box, may damage the modules and cause physical harm to the staff. If the wind is too heavy avoid handling solar panels The box should be placed horizontally to avoid tilting.

All staff involved in transport, storage and handling of Solar PV should wear gloves, safety shoes, safety goggles and hard hats.

• Do not step on cartons containing PV modules

Operation of Batching plant

1. Maintenance of the general site operations

- Maintain all the equipment including dust collection equipment to prevent any leaks.
- Concrete batching operation needs to be undertaken away from residential locations to minimize dust and noise impacts.
- All concrete mixing operations should be undertaken during daytime to minimize noise impacts.
- All staff involved in batch plant operation should wear, safety hats, dust masks, safety shoes, goggles and gloves.
- Required safety signs should be installed at the batching plant site with warnings for dust and noise highlighted.

2. Material handling and storage

- Aggregates and sand required for concrete mixing should be handled and stored in an enclosed space. Enclosed storage bins or enclosed sealed bags.
- As much as possible avoid using chemical concrete additives since they are more toxic. Instead, use sugar or wood based admixers.
- Where chemical additives are approved to be used, need to store them in an enclosed space on a hard-impermeable surface.

3. Mixer feed operations

- Use the enclosed batch mixer feed as dust prevention and visible emissions.
- Use the spray device to prevent dust emissions.
- Conduct all the mixing operations from an enclosed space to help prevent emission of dust.

4. Conveyors

- To prevent dust emissions, the belt conveyors should be enclosed on both sides.
- All conveyor transfer points should be enclosed by fitting the flexible seals to prevent dust.
- The turning point of any conveyor should be provided with scrappers to prevent dust collection on the surface belt

5. Mixing and loading operations

- Loading concrete should be in such a way that minimizes dust emissions.
- All the air borne dust emission generated by material loading and mixing operations should be vented to fabric filtering system.
- The concrete mixers and other vehicles should be cleaned off after the loading and mixing operations to wash off the mud, dust deposited on the wheels and body.

6. Fugitive dust

- Use water sprays or dust suppression agents to reduce dust.
- An air extraction and filtration system for collecting the generated dust should be installed.

7. Waste concreteCollect the w

 Collect the waste concrete in suitable washout pits where it becomes gravel, sludge and sand which can later be reused.

8. Waste water

 Waste and contaminated water should be directed to onsite settling ponds and it can be reused later in for dust control, rinsing trucks exteriors.

Construction Site and Construction Workers

- All provisions that are required under Health and Safety Regulation for Construction Industry (2019/R-156) should be strictly adhered.
- All workers should be provided with Personal Protective Equipment (PPE) by the contractor/Investor. In this regard the following needs to be observed:
- Hard hats should be used by all workers when undertaking construction and when undertaking inspections at height.
 - ✓ Enclosed safety shoes should be worn by all construction workers.
 - ✓ Safety harness should be used by all workers when climbing heights at project sites.
 - ✓ Electrical Protective gloves should be provided to workers when dealing with electrical components.
 - ✓ Chemical protective gloves should be provided to all workers when dealing with any chemicals.
 - ✓ Construction safety goggles should be worn by all construction workers.
 - ✓ Ear plugs should be worn by all construction workers working in environments with high noise (working above 75 decibles).
 - ✓ Masks should be worn when dealing with chemicals and when working in dusty environments.
- All chemicals should be stored on hard surfaces and should be covered.
- Portable drinking water should be available at the construction site during construction phase.
- Adequate safety signs should be installed at the work site giving clear direction. These should be provided in addition to English, Dhivehi and in the language of the workforce.
- Construction work site should be demarcated & fenced, and warning signs should be displayed both in English and Dhivehi.
- When construction is undertaken clearly demarcated bins for waste disposal needs to be placed and emptied daily.
- Open pits should not be left for water to accumulate for a long time
- Any stockpiled sand needs to be covered to prevent sand particles from being airborne.
- All vehicles and equipment used for the project needs to be used by well trained personnel.
- Any scaffolding used should be to British Standard (BS1139).
- When working at night adequate lighting should be provided.

	 A designated toilet facility should be available within 10 minutes of the construction site. Breaks should be given to the workforce during mealtimes. Fire fighting equipment should be available at the construction site, at the workers accommodation and any storage areas used for the project. The site needs to be cleaned daily following completion of days work. The maximum working hours of all construction workers should be 48 hours per week as per the Employment Act of Maldives.
Work inside the airport area	 Construction timing needs to be approved from regional airports and aviation security. Entrance and exit from the airport area needs to be coordinated with aviation security command and regional airports. All safety requirements of Maldives Civil Aviation Authority needs to be adhered to during both construction and operational phase.
Aviation Safety for operational phase	 A glare assessment needs to be undertaken and the panels needs to be angled such that glare does not become an issue for airplanes and the air traffic control tower. Regular inspections of the PV panel structures (minimum quarterly) need to be undertaken and any issues need to be resolved immediately.
Solid and construction waste during construction phase	 For domestic waste produced by the staff clearly demarcated bins for waste disposal needs to be placed and emptied daily. For construction solid waste should be cleared from work site every day and placed in a designated location.
Solar Panel waste following lifetime	The panels should be either recycled or taken to a certified e-waste management facility. Preference should be given to recycling. Prior approval needs to be attained from Ministry prior to undertaking this activity.
Emissions from vehicles	All vehicles used for the project should have an up to date road worthiness.
Dust, Noise and Vibration	 Restricting working hours from morning 06 to evening 06. Keeping construction equipment properly stored and secured at a location approved by the council Materials that are stockpiled at the location for a long period of time should be covered to minimize impact of dust generation due to windy conditions. Ensure that the construction site is wetted regularly to minimize impact of dust as a result of the project.
Groundwater	 All chemicals used should be stored on hard surfaces on enclosed spaces. All chemicals should be handled using chemical protective gloves.

	All storage containers need to be inspected regularly for any leaks.
	 Where dewatering is required, the dewatering permit should be attained as per the requirements of Dewatering Regulation (R-1697/2013). Dewatering activities where required needs to be completed
	within the shortest possible time.
Traffic and Road closure	All closures need to be preannounced
	All road closures need to be coordinated with the council and
	Police
	Clear markings need to be placed on roads during road closure
	with indicative lights and warning signs.
	 Following backfilling and resurfacing where required, must ensure that preexisting levels are maintained.
Impacts of cultural historical	No piling works should be undertaken at the northern section of
places	the panel installation which is close to Vashoveyo historical/cultural site.
	• In case of chance find the procedure highlighted in section 6.7 of
	the ESMF of the project needs to be followed.
Damage to Utility lines and	The investor/contractor should come into agreement with each
other cables	and every service provider regarding how any damage is going to be fixed.
	Identify the cable routes, utility lines prior to construction
	commencement and ensure that such areas are avoided.
	Where chance damage occurs the investor needs to make
	arrangements to fix the damage within 24 hours of damage.
Labour related impacts	If foreign labour is used the labour force needs to be briefed on
_	the language, culture and customs of Maldives.
	It is imperative that the comprehensive Labour Management
	Procedures (LMP) developed for the project is followed (link:
	https://www.environment.gov.mv/v2/en/download/10026)
	Constant and reliable electricity supply should be available at
	project office and accommodation site.
	Shower and toilet facilities should be available at temporary
	accommodation site.
	Toilet and drainage should be connected to local sewer system,
	where not available septic tanks should be used for treatment
	prior to disposal.
	A minimum ratio of 01 toilet/shower per 20 workers should be
	maintained. Separate facilities should be provided for men and
	women.
	Individual bedding should be provided to all workers. Standard graces for individual belongings should be provided for all
	 Storage space for individual belongings should be provided for all workers.
	Male and Female workforce needs to be housed separately.
	Designated locations for waste disposal with clearly marked bins needs be established. Bins need to be emptied daily.
	Sufficient lighting and cooling systems need to be established.
	 Portable drinking water should be provided.
	The site needs to be cleaned daily.

- Monthly inspections to determine pest infestation of the site should be undertaken.
- Meals if prepared from a local café or restaurant should be from a Maldives Food and Drug Authority certified facility.
- If foreign labor is used, prior to mobilization the construction workers should be briefed in their language on customs of Maldives.
- The labour force should be made aware of the rules and regulations pertaining to the protected areas of the island.
- If Covid19 restrictions are in place all guidelines issued by Health Protection Agency of Maldives need to be followed.
- If Covid19 restrictions are in place, investor/contract needs to attain advice Health Protection Agency of Maldives prior to mobilization and any guidance needs to be strictly followed.

11 Annex 10: Risk Matrix

Construction phase						
Risks	Party at risk	Probability	Significance	Overall score Risk Score	Risk Level	Comments
Vegetation Clearance	Environment	8	5	13	Moderate	Some vegetation will have to be removed as part of the project. Can be managed with proper mitigation measures/supervision
Disruption of transport activities	Public	3	3	6	Low	Can occur during cable laying, however very minimal cable laying involved with proper coordination with authorities impacts are unlikely.
Falling to open pits	Public/Workforce	3	7	10	Moderate	Can be managed with proper mitigation measures/supervision
Mosquito breeding at open pits	Public	3	7	10	Moderate	Can be managed with proper mitigation measures/supervision

Electrocution due to open wiring	Public/Workforce	3	8	11	Moderate	Can be managed with proper mitigation measures/supervision
Falling objects as the project involves working at heights	Public/Workforce	3	8	11	Moderate	Can be managed with proper mitigation measures/supervision
Unattended equipment left in site without proper supervision leading to public use accidents and hazards.	Public	2	8	10	Moderate	Can be managed with proper mitigation measures/supervision
Chemicals (this primarily include water proofing agents, any other approved admixtures used for concreting and used oil) at site left unattended can expose the public to health hazards.	Public	2	8	9	Moderate	Can be managed with proper mitigation measures/supervision
Exposure to dust from concrete mixing.	Public/Workforce	5	8	13	Moderate	Can be managed with proper mitigation measures/supervision
Noise disturbance	Public/Environment	1	5	6	Low	Considering the construction methodology low
Vibration disturbance	Public/Environment	1	5	6	Low	Considering the construction methodology low

Damage to cables and utility lines	Other service providers	8	8	16	High	In most of the islands the exact location of cables are difficult to determine, hence the risk is high
Damage to public buildings during cable laying works	Public	3	3	6	Low	Based on the small scope highly unlikely
Risk of spills from fuels, chemicals, waste oil and other hazardous materials used during construction phase.	Environment/Public	4	8	12	Moderate	Can be managed with proper mitigation measures/supervision
Road accidents as a result of construction work	Public/workforce	4	8	12	Moderate	Can be managed with proper mitigation measures/supervision
Flooding Impact due to inadequate levelling	Environment/Public	2	6	8	Moderate	Can be managed with proper mitigation measures/supervision
Impacts on environmentally protected and sensitive areas	Environment	1	5	6	Low	The construction site is far from Protected and Sensitive areas of the island
Impact on biodiversity (protected species, sensitive species etc)	Environment	1	5	6	Low	The construction site is far from Protected and Sensitive areas of the island
Risk of Fire	Public/Worforce	3	8	11	Moderate	Can be managed with proper mitigation measures/supervision

Injury construction workforce due to improper use of equipment/machinery and work methodology	Workforce	4	8	12	Moderate	Can be managed with proper mitigation measures/supervision
Lack of Sanitation and clean drinking water at worker accomodation and project site(s)	Workforce	4	8	12	Moderate	Can be managed with proper mitigation measures/supervision
Overcongestion of workforce in small space	Workforce	6	7	13	Moderate	Can be managed with proper mitigation measures/supervision
Unhygenic food available for construction workfoce	Workforce	4	7	11	Moderate	Can be managed with proper mitigation measures/supervision
Lack of access to shower facility at worker accomodation	Workforce	2	8	10	Moderate	Can be managed with proper mitigation measures/supervision
Lack of adequate meals	Workfoce	2	8	10	Moderate	Can be managed with proper mitigation measures/supervision
Mosquito breeding at worker accomodation and project site (s)	Public/Workforce	8	7	15	High	Common issue in construction sites in Maldives hence the risk is high
Pest infestation at worker accomodation and project site (s)	Public/Workforce	8	7	15	High	Common issue in construction sites in Maldives hence the risk is high

Lack of clearly demarcated designated areas for waste disposal at the project site (s)	Environment/Public	5	8	13	Moderate	Can be managed with proper mitigation measures/supervision
Social conflicts with community	Public	1	5	6	Low	Even though there is a recent increase in such cases, was a whole considering the amount of projects undertaken such issues occur rarely
Covid 19 transmission through contractor workforce to the community	Public	3	8	11	Moderate	Can be managed by adhering to the guidelines by Health Protection Agency
Emissions from vehicles used in construction leading to air pollution	Environment/pollution	3	3	6	Low	From a global scale any emissions from the project will be minimal. Can be reduced negligible with proper mitigation and supervision
Gender based violence by the construction workforce	Public	1	5	6	Low	As a whole considering the amount of projects undertaken such issues occur rarely
Cultural heritage area impacts	Public	4	7	12	Moderate	Considering proximity. However can be managed with proper mitigation/supervision

						Can be managed with
Disturbance to operations of	Public/Regional	5	8	13		proper mitigation
Airport	Airports				Moderate	measures/supervision

Operational phase						
Risks	Party at risk	Probability	Sginificance	Overall score Risk Score	Risk Level	Comments
Risk of damage to structure due to lack of maintenance leading public hazards	Public/Environment	3	3	6	Low	It is in the best interest of the developer to maintain the site, as the developer sells electricity to utility through PPA.
Transformer if not enclosed leading to electrocution to public	Public	3	3	6	Low	Through design/supervision will ensure that it is enclosed
Risk of fire due to faults in electrical equipments	Public/Workforce	3	3	6	Low	International standards are used to ensure quality of installation, hence unlikely
Lightening risk	Public	1	3	4	Low	
Improper disposal of hazardous waste	Public	1	3	4	Low	Conditioned in agreements, can be managed with proper supervision

Glare Impacts to Aircrafts	Public/Civil Aviation Authority/Airlines	1	5	6	Low	Considering a glare assessment is done the probability of this is unlikely as long as the restrictions mentioned in the assessment are enforced. Such projects successfully implemented
						in airports in other
						countries as well.

Scoring scheme for risks	
0 to 7	Low
7 to 14	Medium
14 to 20	High